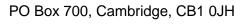


PLANNED TREE MAINTENANCE

Tree Works Notification			Created	l By:		
Public Scrutiny			Date:			
Tree Works refer	ence nur	nber and sched	ule title			
Wards included v	within nla	anned works:				
	Within pie					
Abbey		East Chestertor	า		en Ediths	
Arbury		Kings Hedges		Romsey		
Castle		Market		Trumpington		
Cherry Hinton		Newnham		West Chesterton		
Coleridge		Petersfield				
Within following Highways	Council	service areas: Housing		Parks	S	
Size of schedule	- based		ees incl			
Small		Medium		Large		
(< 10 trees)		(11 - 50 trees)			O trees)	
Brief description	of the w	orks				



www.cambridge.gov.uk • Switchboard: 01223 457000



Tree Works Notification

For tree works submitted under a 'Tree Works Notification' I refer you to Policy GM3 of the Cambridge City Council Citywide Tree Strategy 2016-2026 Part 2:

"All planned tree works will be published on the Council website and through site notices for the community to access at least 20 working days before implementation. The council sees this as an important tool for communicating to the local community about tree work planned for their area and the reasons why the works are necessary." https://www.cambridge.gov.uk/tree-strategy

The notification period will run for 20 days from the date of publication of the schedule.

The majority of the works contained within these schedules consists of minor pruning to address health and safety issues, or more significant works to remove trees that are obviously dead, dying or diseased, or replacement planting for trees that have been removed.

A brief outline of the planned works can be found in the table shown above however; full details of the planned works can be found within the attached schedules and maps.

Please note: where trees are due to be felled, these are marked on site with green tape.

Public Scrutiny

For tree works submitted for 'Public Scrutiny' A brief outline of the planned works which we wish to be publicly scrutinised can be found within the attached schedules and maps which will be available for ten working days following the date of publication.

The planned works could involve either removing healthy trees over 75mm in diameter as measured at 1.5m above ground level and/or any tree work or batch of works that will have a significant impact on the landscape character of an area as assessed by an arboricultural officer. This will include crown reductions of over 30% in branch length on trees that have not previously been reduced.

The table above provides details of the works which are open for public scrutiny, please note that some tree works schedules may contain other works in other service areas than those open to this level of scrutiny. The following details only relate to the significant works considered for scrutiny. Please note: where trees are

due to be felled, these are clearly marked on site with green tape.

I refer you to Policy GM5 of the Cambridge City Council <u>Citywide Tree Strategy</u> 2016-2026 Part 2:

"When considering tree works on City Council land, the Council will invite resident and stakeholder comment regarding the following kinds of work:

- a) Any tree work which will have a significant impact on the character of an area.
- b) Felling healthy trees of over 75mm diameter"

If you wish to make a comment about any of the works proposed, please submit them via this link: <u>Comment on a tree work schedule</u>. All unresolved objections to tree work subject to public scrutiny will be determined by the relevant Executive Councillor.



ARBORICULTURAL WORKS ORDER

Sheet: 1 of 21 Works Order

Item Ref: 02345

Location:

LWO Kings Hedges TMP

Order no/ref:

Contract/Client Ref: Item created: 16 January 2025

Priority of works: Start on/after: Complete by:

Site type:

Tree/Item code Species/Work required

Rate Quantity

Cost

Abbots Close (ABBOTC), Kings Hedges

Sgl/3 (220008) Sorbus (Rowan) (Sorbus aucuparia) Abbots close on green opposite no.6

(///necks.boost.stuck)

RFR Rem - tree for replant

1 tree

0.00

Abercorn Place (ABERCP), Kings Hedges

Sgl/11 (234640) Gleditsia (Honey Locust) (Gleditsia triacanthos) o/s 9 (///winner.slide.note)

CRB C/R - to clear building by 4-5m

1 tree

0.00

Arden Road (ARDENR), Kings Hedges

SgI/2 (241216) Prunus (Unspecified) (Prunus species) Arden road on grass next to garages.

(///slurs.sunset.longer)

RST Rem - stump

1 tree

0.00

Bayford Place (BAYFOP), Kings Hedges

Sql/1 (220800) Sorbus (Rowan Cv.) (Sorbus aucuparia Cv.) opp 43 (///sparks.code.tame)

RST Rem - stump

1 tree

0.00

Birch Close (BIRCHC), Kings Hedges

Sgl/15 (420673) Leyland Cypress (Common) (x Cupressocyparis leylandii) along wall

(///middle.shiny.safely)

RBR Rem - tree by root

1 tree

0.00



ARBORICULTURAL WORKS ORDER

Sheet: 2 of 21 Works Order

Tree/Item code	Species/Work required	Rate	Quantity	Cost
Consul Court (CONS	JC), Kings Hedges			
	Ash (Common) (Fraxinus excelsior) opp 9 (///violin.reform.ho to clear building by - 3-4m. prune limbs into main trunk and ranches as necessary.	mes)	1 tree	0.00
Edgecombe (EDGECO	D), Kings Hedges			
SgI/42 (224256) RFR Rem -	Birch (Silver) (Betula pendula) s/o 22 (///shovels.comic.dine tree for replant	er)	1 tree	0.00
Hercules Close (HER	CUC), Kings Hedges			
SgI/9 (225828) RFR Rem -	Prunus (Unspecified) (Prunus species) o/s 46 Roman Crt (///z tree for replant	zone.larç	ge.winter) 1 tree	0.00
Kent Way (KENTWA)	, Kings Hedges			
SgI/7 (227080) RFR Rem -	Ash (Single Leaved) (Fraxinus excelsior 'Diversifolia') s/o 16 (///bridge.gangs.bend) tree for replant		1 tree	0.00
Kirkby Close (KIRKB	C), Kings Hedges			
SgI/1 (420620) SIB Sever	Maple (Sycamore) (Acer pseudoplatanus) o/s garage block (///jungle.buddy.jazzy) ivy at base of tree		1 tree	
Legion Court (LEGIO	C), Kings Hedges			
Sgl/6 (238628) CRB C/R - buildi	Lime (Small Leaved) (Tilia cordata) o/s 6 (///wedge.tight.inv to clear building by - create 3-4m gap between tree and ng.	ent)	1 tree	0.00



ARBORICULTURAL WORKS ORDER

Sheet: 3 of 21 Works Order

Tree/Item code	Species/Work required	Rate	Quantity	Cost
Lovell Road (LOVI	ELR), Kings Hedges			
SgI/39 (229300) CRB C/F	Pear (Callery Cv.) (Pyrus calleryana 'Chanticleer') side of 118 (///modes.bolt.plank) R - to clear building by 2.5m		1 tree	0.00
Minerva Way (MIN	ERW), Kings Hedges			
SgI/5 (230420) RFR Rer	Pine (Scot's) (Pinus sylvestris) Open space at start (///prompn - tree for replant	ting.racir	ng.cable) 1 tree	0.00
	Maple (Silver) (Acer saccharinum) adj car park access (///sp gardenside to 6m - gutter height. R - to clear building by - 3-4M.	oots.trap	desk) 1 tree 1 tree	0.00 0.00
Portico Walk (POF	RTIW), Kings Hedges			
	Prunus (Wild Cherry) (Prunus avium) adj lamp post no.4 (///ln - tree by root n - tree to ground level	ace.storr	n.care) 1 tree 1 tree	0.00 0.00
Sackville Close (S.	ACKVC), Kings Hedges			
CRB C/F	Maple (Norway) (Acer platanoides) grass opp 13-18 (///cruswn lift to 5m - lift over garden and lamppost. R - to clear building by - create 5m gap between tree and lding.	h.deflect	ion.shield) 1 tree 1 tree	0.00
Turpyn Court (TU	RPYC), Kings Hedges			
SgI/31 (240090) RST Rer	Gleditsia (Honey Locust) (Gleditsia triacanthos) os 6/7 (///ranch.insist.incomes) n - stump - stump only.		1 tree	0.00



ARBORICULTURAL WORKS ORDER

Sheet: 4 of 21 Works Order

0.00

Item Ref: 02345

Tree/Item code Species/Work required Rate Quantity Cost

Villa Court (VILLAC), Kings Hedges

Sgl/8 (240612) Hornbeam (Fastigiate) (Carpinus betulus 'Fastigiata') o/s 12 (///strike.ever.shift)

CRB C/R - to clear building by - create 3m gap between tree and 1 tree

building.

Sgl/9 (240608) Hornbeam (Fastigiate) (Carpinus betulus 'Fastigiata') o/s 8 (///live.lucky.badge)
CL5 Crown lift to 5m - lift to gutter height 1 tree

Sgl/11 (240632) Prunus (Wild Cherry) (Prunus avium) o/s 6 Roman Courts (///closer.kept.body)
CLCRB Lift and/or reduce to ensure 2m clearance vertically and laterally 1 tree
from tree to adjacent structures.

Expenditure code analysis:-

Expenditure code not specified

Schedule item analysis :-

CLG C/L - gardenside to 1 tree @ 0.00 C/R - to clear building by **CRB** 7 trees @ 0.00 **RBR** Rem - tree by root 2 trees @ 0.00 Rem - tree for replant 5 trees @ 0.00 **RFR RGL** Rem - tree to ground level 1 tree @ 0.00 3 trees @ 0.00 **RST** Rem - stump

Contractor:		Total cost:	0.00
-------------	--	-------------	------

Issued by:

Jake Camilleri



Sheet: 5 of 21



This map is reproduced from Ordnance Survey material with the permission of Her Majesty's Stationery Office (c) Crown copyright.
Unauthorised reproduction infringes Crown copyright and may lead to prosecution or civil proceedings." Cambridge City Council (Licence No. 100019730) 2006.



Sheet: 6 of 21



This map is reproduced from Ordnance Survey material with the permission of Her Majesty's Stationery Office (c) Crown copyright.

Unauthorised reproduction infringes Crown copyright and may lead to prosecution or civil proceedings." Cambridge City Council (Licence No. 100019730) 2006.



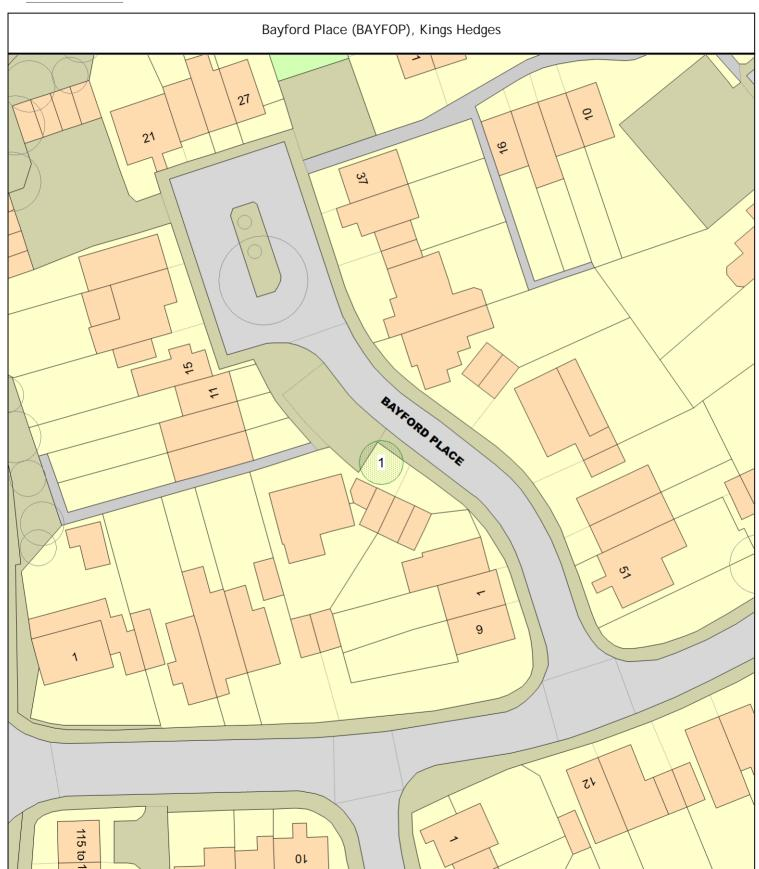
Sheet: 7 of 21



This map is reproduced from Ordnance Survey material with the permission of Her Majesty's Stationery Office (c) Crown copyright.
Unauthorised reproduction infringes Crown copyright and may lead to prosecution or civil proceedings." Cambridge City Council (Licence No. 100019730) 2006.



Sheet: 8 of 21



This map is reproduced from Ordnance Survey material with the permission of Her Majesty's Stationery Office (c) Crown copyright.
Unauthorised reproduction infringes Crown copyright and may lead to prosecution or civil proceedings." Cambridge City Council (Licence No. 100019730) 2006.



Sheet: 9 of 21

Item Ref: 02345





Sheet: 10 of 21

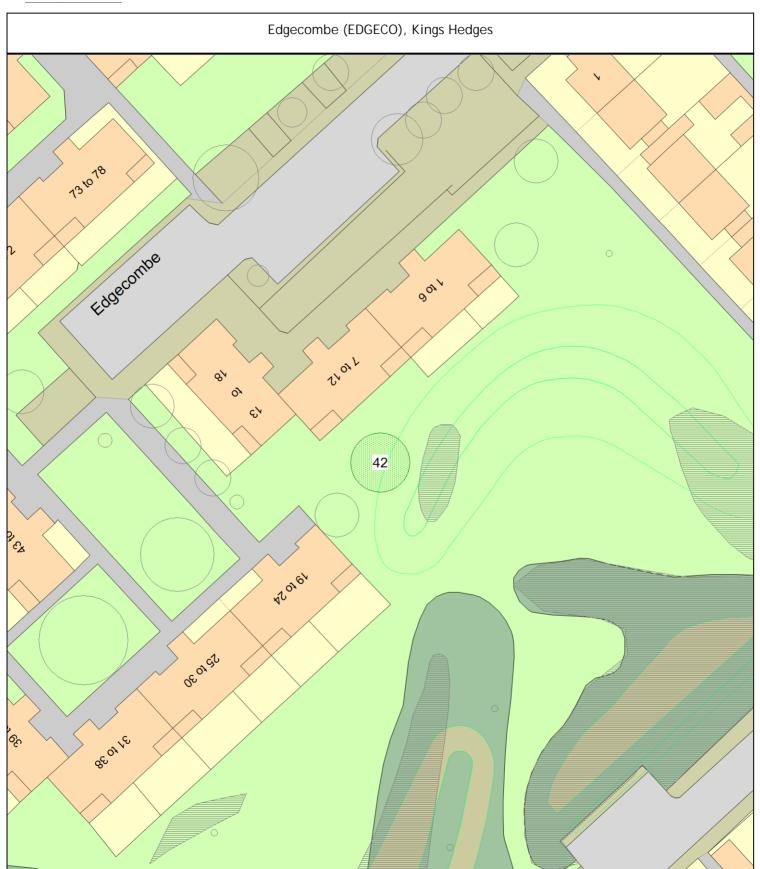


This map is reproduced from Ordnance Survey material with the permission of Her Majesty's Stationery Office (c) Crown copyright.

Unauthorised reproduction infringes Crown copyright and may lead to prosecution or civil proceedings." Cambridge City Council (Licence No. 100019730) 2006.



Sheet: 11 of 21



This map is reproduced from Ordnance Survey material with the permission of Her Majesty's Stationery Office (c) Crown copyright.
Unauthorised reproduction infringes Crown copyright and may lead to prosecution or civil proceedings." Cambridge City Council (Licence No. 100019730) 2006.



Sheet: 12 of 21

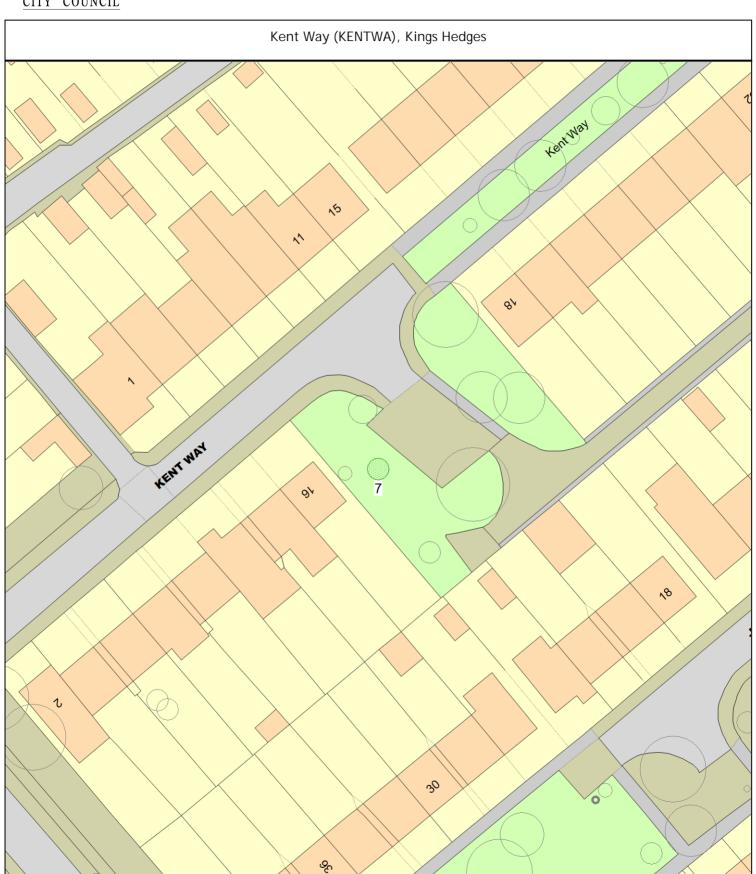
Item Ref: 02345





Sheet: 13 of 21

Item Ref: 02345





Sheet: 14 of 21

Item Ref: 02345





Sheet: 15 of 21

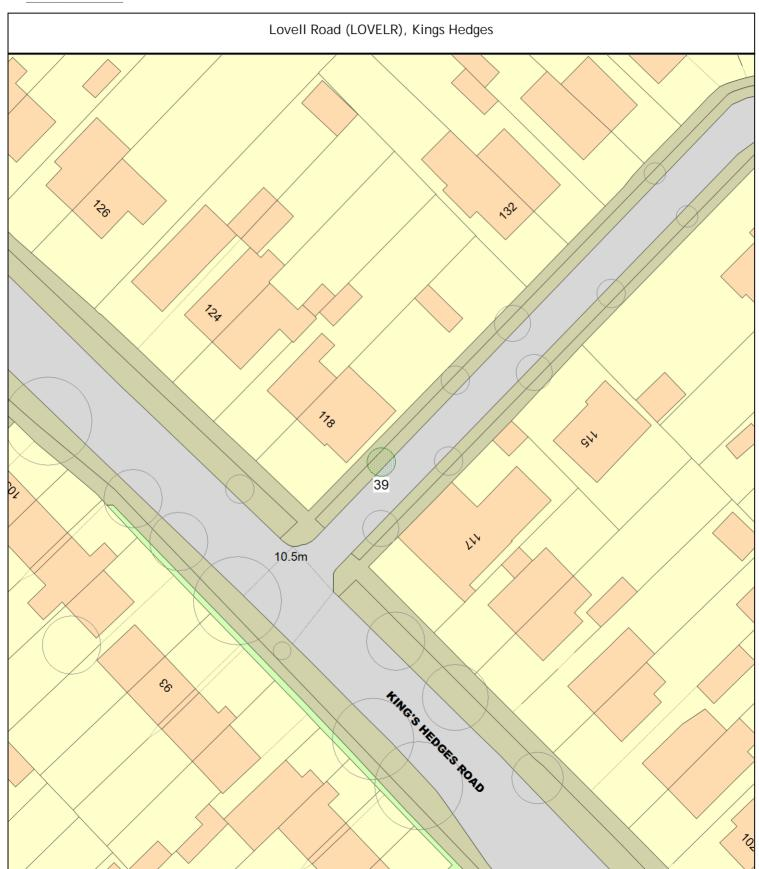


This map is reproduced from Ordnance Survey material with the permission of Her Majesty's Stationery Office (c) Crown copyright.
Unauthorised reproduction infringes Crown copyright and may lead to prosecution or civil proceedings." Cambridge City Council (Licence No. 100019730) 2006.



Sheet: 16 of 21

Item Ref: 02345





Sheet: 17 of 21

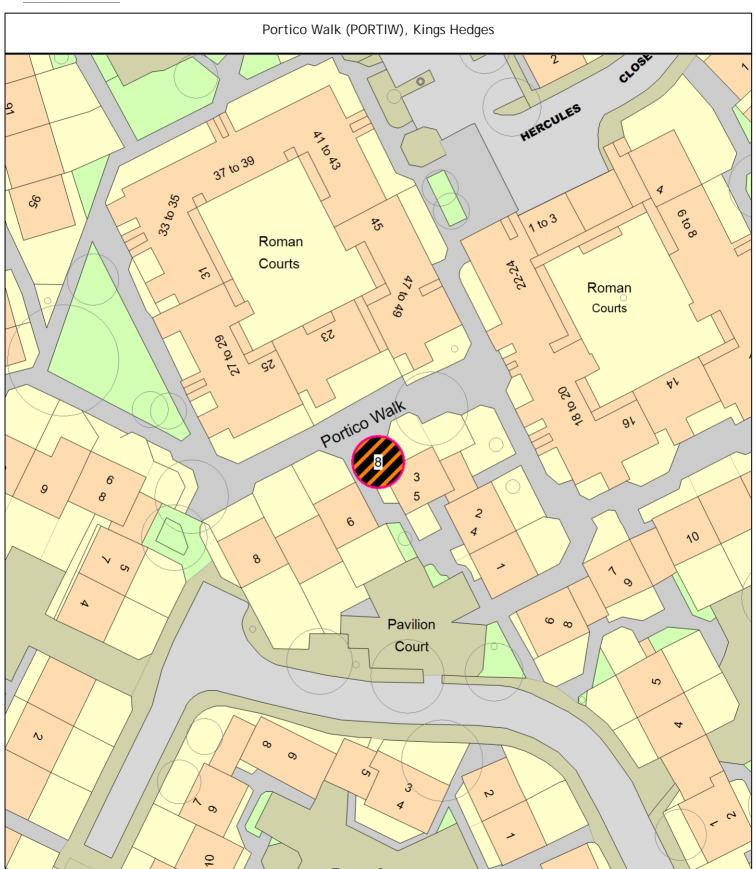
Item Ref: 02345





Sheet: 18 of 21

Item Ref: 02345





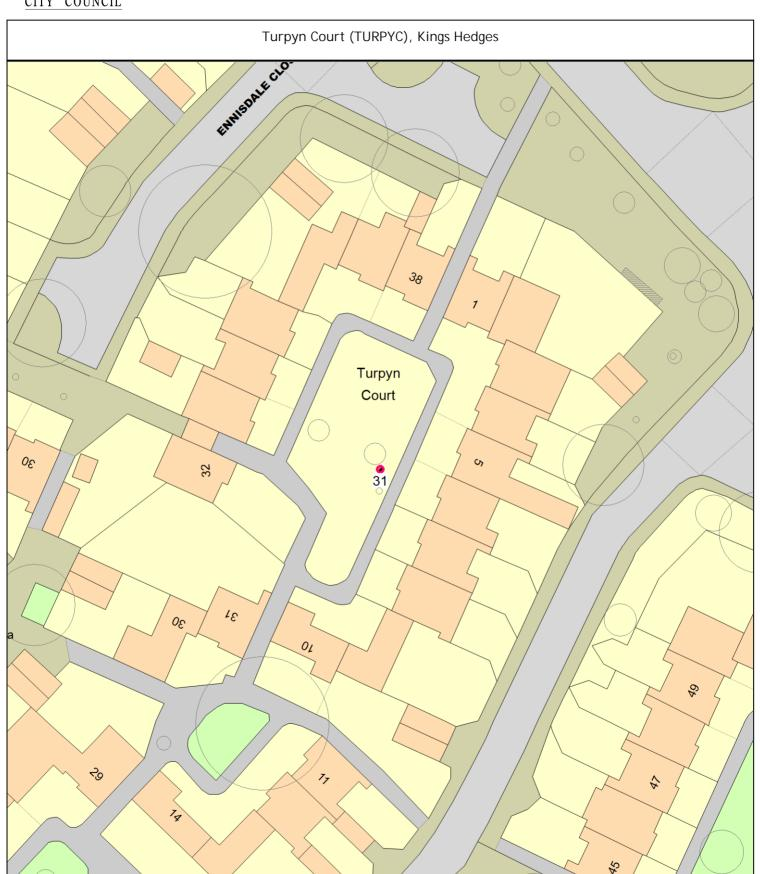
Sheet: 19 of 21



This map is reproduced from Ordnance Survey material with the permission of Her Majesty's Stationery Office (c) Crown copyright.
Unauthorised reproduction infringes Crown copyright and may lead to prosecution or civil proceedings." Cambridge City Council (Licence No. 100019730) 2006.



Sheet: 20 of 21



This map is reproduced from Ordnance Survey material with the permission of Her Majesty's Stationery Office (c) Crown copyright.
Unauthorised reproduction infringes Crown copyright and may lead to prosecution or civil proceedings." Cambridge City Council (Licence No. 100019730) 2006.



Sheet: 21 of 21



This map is reproduced from Ordnance Survey material with the permission of Her Majesty's Stationery Office (c) Crown copyright.

Unauthorised reproduction infringes Crown copyright and may lead to prosecution or civil proceedings." Cambridge City Council (Licence No. 100019730) 2006.