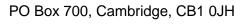


PLANNED TREE MAINTENANCE

Tree Works Notification			Created	d By:		
Public Scrutiny			Date:			
Tree Works reference number and schedule title						
Wards included v	within nla	anned works:				
	Within pie					
Abbey		East Chestertor	า		en Ediths	
Arbury		Kings Hedges		Rom		
Castle		Market			pington	
Cherry Hinton		Newnham		West	Chesterton	
Coleridge		Petersfield				
Within following Highways	Council	service areas: Housing		Parks	S	
Size of schedule	- based		ees incl			
Small		Medium		Large		
(< 10 trees)		(11 - 50 trees)			Otrees)	
Brief description	of the w	orks				



www.cambridge.gov.uk • Switchboard: 01223 457000



Tree Works Notification

For tree works submitted under a 'Tree Works Notification' I refer you to Policy GM3 of the Cambridge City Council Citywide Tree Strategy 2016-2026 Part 2:

"All planned tree works will be published on the Council website and through site notices for the community to access at least 20 working days before implementation. The council sees this as an important tool for communicating to the local community about tree work planned for their area and the reasons why the works are necessary." https://www.cambridge.gov.uk/tree-strategy

The notification period will run for 20 days from the date of publication of the schedule.

The majority of the works contained within these schedules consists of minor pruning to address health and safety issues, or more significant works to remove trees that are obviously dead, dying or diseased, or replacement planting for trees that have been removed.

A brief outline of the planned works can be found in the table shown above however; full details of the planned works can be found within the attached schedules and maps.

Please note: where trees are due to be felled, these are marked on site with green tape.

Public Scrutiny

For tree works submitted for 'Public Scrutiny' A brief outline of the planned works which we wish to be publicly scrutinised can be found within the attached schedules and maps which will be available for ten working days following the date of publication.

The planned works could involve either removing healthy trees over 75mm in diameter as measured at 1.5m above ground level and/or any tree work or batch of works that will have a significant impact on the landscape character of an area as assessed by an arboricultural officer. This will include crown reductions of over 30% in branch length on trees that have not previously been reduced.

The table above provides details of the works which are open for public scrutiny, please note that some tree works schedules may contain other works in other service areas than those open to this level of scrutiny. The following details only relate to the significant works considered for scrutiny. Please note: where trees are

due to be felled, these are clearly marked on site with green tape.

I refer you to Policy GM5 of the Cambridge City Council <u>Citywide Tree Strategy</u> 2016-2026 Part 2:

"When considering tree works on City Council land, the Council will invite resident and stakeholder comment regarding the following kinds of work:

- a) Any tree work which will have a significant impact on the character of an area.
- b) Felling healthy trees of over 75mm diameter"

If you wish to make a comment about any of the works proposed, please submit them via this link: <u>Comment on a tree work schedule</u>. All unresolved objections to tree work subject to public scrutiny will be determined by the relevant Executive Councillor.



ARBORICULTURAL WORKS ORDER

Sheet: 1 of 88
Site Instruction

Item Ref: 02145

Location:

PLA citywide planting batch 3 v2

Order no/ref:

Contract/Client Ref:

Item created: 15 December 2023

Priority of works:

Start on/after:

Complete by: 31 December 2023

Site type:

Tree/Item code

Species/Work required

Quantity

Akeman Street (AKEMAS), Arbury

Sql/2 (541600) Alder (Golden) (Alnus incana 'Aurea') o/s 14 (///navy.silks.shrimp)

PLOT Planting specification - Other (See comments)

1 tree

Apthorpe Way (APTHOW), Kings Hedges

SgI/56 (234960) Sorbus (Whitebeam Cv.) (Sorbus aria 'Majestica') s/o 32 Beales Way

(///trendy.headed.sling)

PLOT Planting specification - Other (See comments)

1 tree

Ashbury Close (ASHBUD), Coleridge

SgI/54 (189932) Sorbus (Swedish Whitebeam) (Sorbus x intermedia) o/s 29 (///legal.voice.tips)

GRUB Remove newly planted tree, take away any tree stakes and fill any 1 tree

holes with topsoil

PLOT Planting specification - Other (See comments) 1 tree

Ashfield Road (ASHFIR), East Chesterton

Sgl/8 (051058) Sea Buckthorn (Willow Leaved) (Hippophae salicifolia 'Streetwise') opp 17/19

(///vote.frosted.impact)

GRUB Remove newly planted tree, take away any tree stakes and fill any 1 tree

holes with topsoil

PLOT Planting specification - Other (See comments) 1 tree

Atkins Close (ATKINC), Kings Hedges

Sgl/23 (242000) Prunus (Japanese Cherry Cv.) (Prunus serrulata 'Sunset Boulevard') Atkins close

end of block see map (///tilt.sorry.kite)

PLOT Planting specification - Other (See comments) 1 tree



ARBORICULTURAL WORKS ORDER

Sheet: 2 of 88

Site Instruction

Item Ref: 02145

1 tree

Tree/Item code		Species/Work required		
Bancroft Clos	se (BAN	CRC), Coleridge		
SgI/9 (1802	(80	Birch (Chinese Red Barked) (Betula albosinensis 'Fascination') o/s 5-6 (///shaky.falls.adding)		
GRUB		ve newly planted tree, take away any tree stakes and fill any with topsoil	1 tree	
PLOT		ng specification - Other (See comments)	1 tree	
SgI/12 (180	232)	Apple (Crab Cv.) (Malus toringo 'Brouwers Beauty') o/s 24 (///accent.atoms.cover)		
GRUB		ve newly planted tree, take away any tree stakes and fill any with topsoil	1 tree	
PLOT		ng specification - Other (See comments)	1 tree	
SgI/15 (180	268)	Birch (Chinese Red Barked) (Betula albosinensis 'Fascination') o/s 20 (///stacks.adults.sums)		
GRUB		ve newly planted tree, take away any tree stakes and fill any with topsoil	1 tree	
PLOT		ng specification - Other (See comments)	1 tree	
SgI/18 (180	256)	Birch (Chinese Red Barked) (Betula albosinensis 'Fascination') o/s 7/9 (///prices.fines.covers)		
GRUB		ve newly planted tree, take away any tree stakes and fill any with topsoil	1 tree	
PLOT		ng specification - Other (See comments)	1 tree	
Brampton Ro	ad (BRA	MPR), Romsey		
SgI/20 (366		Pear (Callery Cv.) (Pyrus calleryana 'Chanticleer') o/s 86 (///waters.ld		
PLOT SPONS		ng specification - Other (See comments) ored Tree Planting Specification t4s1700070184BF7Z9	1 tree 1 tree	
SgI/38 (537		Birch (Swedish) (Betula pendula 'Dalecarlica') (///guards.palms.unique		
	holes	ve newly planted tree, take away any tree stakes and fill any with topsoil	1 tree	
PLOT	Plantir	ng specification - Other (See comments)	1 tree	
Brimley Road (BRIMLR), Arbury				

8 (388252) Prunus (Bird Cherry) (Prunus padus) on verge os 17 (///raced.decay.assume) PLOT Planting specification - Other (See comments) 1 tre



ARBORICULTURAL WORKS ORDER

Sheet: 3 of 88

Site Instruction

Item Ref: 02145

Tree/Item code Species/Work required Quantity

Buchan Street (BUCHAS), Kings Hedges

Sgl/8 (221364) Prunus (Sargent's Cherry) (Prunus sargentii 'Rancho') Buchan Street os shops

(///complains.weep.composers)

PLOT Planting specification - Other (See comments)

1 tree

Sgl/34 (221368) Apple (Crab Cv.) (Malus x moerlandsii 'Profusion') Buchan Street os shops

(///hint.cubs.spaces)

PLOT Planting specification - Other (See comments)

1 tree

Cameron Road (CAMERR), Kings Hedges

Sgl/37 (226812) Birch (Chinese Red Barked) (Betula albosinensis 'Fascination') Cameron Road

along side of chapel car park (///goes.guises.modes)

PLOT Planting specification - Other (See comments)

1 tree

Sgl/39 (226816) Birch (Chinese Red Barked) (Betula albosinensis 'Fascination') Cameron Road

along side of chapel car park (///tops.shops.flags)

PLOT Planting specification - Other (See comments)

1 tree

Campkin Road (CAMPKR), Kings Hedges

Sgl/157 (228044) Pear (Callery Cv.) (Pyrus calleryana 'Chanticleer') Campkin Road see map

(///leaves.ideas.tricky)

PLOT Planting specification - Other (See comments)

1 tree

Chapel Street (CHAPES), East Chesterton

Sgl/2 (045448) Alder (Grey) (Alnus incana) Chapel St entrance (///space.drape.stones)

PLOT Planting specification - Other (See comments)

1 tree

SPONS Sponsored Tree Planting Specification t4s off plantform LH

1 tree

t4s off plantform LH

Cheddars Lane (CHEDDL), Abbey

Sgl/3 (028404) Plane (Oriental Cv.) (Platanus orientalis 'Minaret') (///grit.moral.closes)

PLOT Planting specification - Other (See comments)

1 tree

Sgl/5 (028400) Plane (Oriental Cv.) (Platanus orientalis 'Minaret') OP MAZDA

(///serve.edits.live)

PLOT Planting specification - Other (See comments)

1 tree



ARBORICULTURAL WORKS ORDER

Sheet: 4 of 88

Site Instruction

Item Ref: 02145

Tree/Item code Species/Work required Quantity

Cherry Hinton Recreation Ground (CHERRO), Cherry Hinton

Sql/87 (506736) Beech (Common) (Fagus sylvatica) (///stow.racing.lied)

PLOT Planting specification - Other (See comments) 1 tree

t4s 1665738235AODDN

Sgl/89 (506740) Beech (Common) (Fagus sylvatica) (///large.buns.jars)

PLOT Planting specification - Other (See comments) 1 tree

Chesterton Road (CHESTS), East Chesterton

Sgl/9 (421416) Thorn (Hybrid Cockspur) (Crataegus x lavallei) o/s 168a (///flame.bunk.mime)
PLOT Planting specification - Other (See comments) 1 tree

Christs Pieces (CHRISQ), Market

Sgl/50 (508012) Lime (Common) (Tilia x europaea) (///bonus.proof.bolt)

PLOT Planting specification - Other (See comments)

t4s 16571222217LYMC

Sgl/78 (508416) Plane (Oriental Cv.) (Platanus orientalis 'Digitata') (///gone.clip.enhancement)

PLOT Planting specification - Other (See comments)

1 tree

1 tree

t4s 1664631877ZHQUX

Cliveden Close (CLIVEC), Castle

Sgl/11 (121210) Birch (Zwisters Glorie) (Betula pendula 'Zwisters Glorie')

(///tester.eagle.quarrel)

PLOT Planting specification - Other (See comments)

1 tree

1 tree

Coldham's Common South (CCSTH), Romsey

Sgl/6 (780004) Hop Hornbeam (European) (Ostrya carpinifolia) (///bland.intro.poem)

PLOT Planting specification - Other (See comments)

Sgl/28 (010348) Lime (Small Leaved Cv.) (Tilia cordata 'Winter Orange') (///demand.tiny.mugs)
PLOT Planting specification - Other (See comments) 1 tree



ARBORICULTURAL WORKS ORDER

Sheet: 5 of 88

02145

Site Instruction

Item Ref:

1 tree

Tree/Item code Species/Work required Quantity

Coldhams Lane (COLDHM), Cherry Hinton

Sgl/170 (141820) Lime (Small Leaved Cv.) (Tilia cordata 'Roelvo') adj Lamp post 91

(///native.tidy.wakes)

PLOT Planting specification - Other (See comments)

Coleridge Recreation Ground (COLERT), Coleridge

SgI/57 (560032) Walnut (Black) (Juglans nigra) (///amount.lower.races)

PLC Planting specification C (Triple stake) 1 tree
PLOT Planting specification - Other (See comments) 1 tree

SgI/195 (511712) Birch (Chinese Red Barked) (Betula albosinensis 'Fascination')

(///curving.grades.tinsel)

GRUB Remove newly planted tree, take away any tree stakes and fill any 1 tree

holes with topsoil

PLA Planting specification A (Single stake) 1 tree

PLOT Planting specification - Other (See comments) 1 tree

Colville Road (COLVIR), Cherry Hinton

Sgl/83 (142212) Apple (Siberian Crab Cv.) (Malus baccata 'Street Parade') o/s 18/20

(///shells.clay.match)

PLOT Planting specification - Other (See comments) 1 tree

Corrie Road (CORRIR), Coleridge

Sgl/41 (182148) Maple (Field Cv.) (Acer campestre 'Elsrijk') (///pill.fault.lanes)

GRUB Remove newly planted tree, take away any tree stakes and fill any 1 tree

holes with topsoil

PLOT Planting specification - Other (See comments) 1 tree

Dennis Road (DENNIS), Abbey

Sgl/4 (028800) Sorbus (Whitebeam) (Sorbus aria) opp. 55 (///sweeter.resources.arrives)

PLOT Planting specification - Other (See comments) 1 tree



ARBORICULTURAL WORKS ORDER

Sheet: 6 of 88

Site Instruction

Item Ref: 02145

Tree/Item code Species/Work required Quantity

Ditton Fields (DITTOF), Abbey

Sgl/1.2 (012034) Gleditsia (Honey Locust Cv.) (Gleditsia triacanthos 'Street Keeper')

(///asset.dream.valve)

PLOT Planting specification - Other (See comments)

1 tree

SPONS Sponsored Tree Planting Specification t4s16971358420GXC5

1 tree

Sgl/57 (011756) Birch (Chinese Red Barked) (Betula albosinensis 'Fascination') o/s 64/66

(///fumes.create.probe)

PLOT Planting specification - Other (See comments)

1 tree

Ditton Walk (DITTOW), Abbey

Sql/20 (022456) Apple (Crab Cv.) (Malus toringo 'Brouwers Beauty') o/s 118

(///moved.salt.manual)

PLOT Planting specification - Other (See comments)

1 tree

Drayton Road (DRAYTR), Cherry Hinton

Sql/7 (143716) Sorbus (Swedish Whitebeam Cv.) (Sorbus x intermedia 'Brouwers') o/s 11

(///roses.solved.varieties)

PLOT Planting specification - Other (See comments)

1 tree

Dudley Road Play Area (DUDLET), Abbey

Sgl/23 (514432) Maple (Field Cv.) (Acer campestre 'Louisa Red Shine') (///silver.flows.bolt)

PLOT Planting specification - Other (See comments)

1 tree

Sgl/43 (514424) Beech (Fern Leaf) (Fagus sylvatica 'Aspleniifolia') (///oils.silver.pepper)

PLOT Planting specification - Other (See comments)

1 tree

East Road (EASTRP), Petersfield

Sql/18 (300696) Alder (Cut Leaved) (Alnus glutinosa 'Imperialis') o/s 120

(///rubble.minus.saves)

PLOT Planting specification - Other (See comments)

1 tree

SgI/33 (300632) Sorbus (Swedish Whitebeam) (Sorbus x intermedia) ROUNDABOUT

(///names.spine.cool)

PLOT Planting specification - Other (See comments)

1 tree



ARBORICULTURAL WORKS ORDER

Sheet: 7 of 88

02145

Site Instruction

Tree/Item code Species/Work required Quantity

Sgl/39 (300648) Judas Tree (Common) (Cercis siliquastrum) ROUNDABOUT

(///fines.scores.caring)

PLOT Planting specification - Other (See comments)

1 tree

Item Ref:

East Road Flats (EASTRO), Petersfield

Sgl/12 (303500) Thorn (Midland Hawthorn Cv.) (Crataegus Iaevigata 'Rosea Flore Pleno') PLAY

AREA/Staffordshire Gardens (///tunnel.recent.became)

PLOT Planting specification - Other (See comments) 1 tree

t4s ninja theory

Sgl/15 (303512) Thorn (Midland Hawthorn Cv.) (Crataegus laevigata 'Rosea Flore Pleno') PLAY

AREA/Staffordshire Gardens (///many.mouse.duck)

PLOT Planting specification - Other (See comments) 1 tree

t4s ninja

Fishers Lane (FISHEL), Cherry Hinton

Sgl/1 (144000) Birch (Chinese Red Barked) (Betula albosinensis 'Fascination') o/s 93/95

(///zest.latest.comb)

PLOT Planting specification - Other (See comments)

1 tree

1 tree

Sgl/11 (144036) Birch (Chinese Red Barked) (Betula albosinensis 'Fascination') o/s 101/103

(///afford.beams.galaxy)

PLOT Planting specification - Other (See comments)

Fontwell Avenue (FONTWA), Castle

SgI/4 (121808) Apple (Crab Cv.) (Malus 'Evereste') verge o/s 19 (///cherry.trendy.curvy)

PLOT Planting specification - Other (See comments)

1 tree

Golding Road (GOLDIR), Coleridge

Sql/27 (190150) Thorn (Hawthorn) (Crataegus monogyna) See plan (///line.slower.pound)

GRUB Remove newly planted tree, take away any tree stakes and fill any

1 tree

holes with topsoil

PLOT Planting specification - Other (See comments)

1 tree



ARBORICULTURAL WORKS ORDER

Sheet: 8 of 88

Site Instruction

Tree/Item code Species/Work required	Quantity
Sgl/38 (190048) Thorn (Broad Leaved Cockspur) (Crataegus x prunifolia) See plan (///courier.exam.silver)	
GRUB Remove newly planted tree, take away any tree stakes and fill any holes with topsoil	1 tree
PLOT Planting specification - Other (See comments)	1 tree
Sgl/40 (190040) Thorn (Broad Leaved Cockspur) (Crataegus x prunifolia) See plan (///farmer.smile.spoke)	
GRUB Remove newly planted tree, take away any tree stakes and fill any holes with topsoil	1 tree
PLOT Planting specification - Other (See comments)	1 tree
Gunhild Close (GUNHIC), Queen Ediths	
SgI/5 (324616) Alder (Spaeth) (Alnus spaethii) opp 2 (///hidden.neck.pens) PLOT Planting specification - Other (See comments)	1 tree
High Street, Cherry Hinton (HIGHSV), Cherry Hinton	
Sgl/9 (146456) Judas Tree (Common) (Cercis siliquastrum) o/s 114 (///freed.square.br PLOT Planting specification - Other (See comments)	reath) 1 tree
Highfield Avenue (HIGHFA), West Chesterton	
SgI/23 (424644) Thorn (Hybrid Cockspur) (Crataegus x Iavallei) o/s 9/11 (///public.eve PLOT Planting specification - Other (See comments)	ery.worry) 1 tree
Hinton Avenue (HINTOA), Queen Ediths	
SgI/7 (326416) Birch (Chinese Red Barked) (Betula albosinensis 'Fascination') o/s 5 (///double.face.hogs)	
GRUB Remove newly planted tree, take away any tree stakes and fill any holes with topsoil	1 tree
PLB Planting specification B (Double stake) PLOT Planting specification - Other (See comments)	1 tree 1 tree
Sgl/19 (326456) Birch (Chinese Red Barked) (Betula albosinensis 'Fascination') o/s 35	
<pre>(///tunnel.clots.issue) PLOT Planting specification - Other (See comments)</pre>	1 tree



ARBORICULTURAL WORKS ORDER

Sheet: 9 of 88

Site Instruction

Tree/Item code	Species/Work required	Quantity
Hobson Road (HBSRD)), Trumpington	
SgI/1 (540952)	Birch (Kashmir) (Betula utilis var. jacquemontii) Hobson Road o/s 21 (///retire.start.pasta)	
	e newly planted tree, take away any tree stakes and fill any with topsoil	1 tree
	g specification - Other (See comments)	1 tree
SgI/2 (540956)	Judas Tree (Common) (Cercis siliquastrum) Hobson Road o/s 19 (///luck.purely.caked)	
	g specification - Other (See comments)	1 tree
Howard Road (HOWA	RR), Abbey	
SgI/27 (015344)	Maple (Field Cv.) (Acer campestre 'Lienco') Howard Road outside 44 (///forget.luxury.soup)	
PLOT Plantin	g specification - Other (See comments)	1 tree
SgI/28 (015072)	Maple (Norway Cv.) (Acer platanoides 'Columnare') grass o/s 44 - 54 (///mental.perky.trips)	
PLOT Plantin	g specification - Other (See comments)	1 tree
SgI/90 (015188)	Birch (Chinese Red Barked) (Betula albosinensis 'Fascination') o/s 112 (///shadow.stretcher.photocopy)	
PLOT Plantin	g specification - Other (See comments)	1 tree
Hulatt Road (HULATR), Queen Ediths	
SgI/7 (327220) PLOT Plantin	Sorbus (Whitebeam) (Sorbus aria) o/s 77 (///gallons.term.saints) g specification - Other (See comments)	1 tree
Jolley Way (JOLLEW)	, Kings Hedges	
SgI/37 (226764)	Sorbus (Bastard Service Tree) (Sorbus x thuringiaca 'Fastigiata') opp 24 (///codes.handy.beyond)	
PLOT Plantin	g specification - Other (See comments)	1 tree
SgI/38 (226772) PLOT Plantin	Alder (Spaeth) (Alnus spaethii) opp 16 (///pretty.gather.post) g specification - Other (See comments)	1 tree



ARBORICULTURAL WORKS ORDER

Sheet: 10 of 88

Site Instruction

Item Ref: 02145

Tree/Item code Species/Work required Quantity

Jubilee Gardens East (JUBGRDSE), West Chesterton

SgI/20 (520456) Lime (Mongolian) (Tilia mongolica) (///risk.matter.trying)

PLOT Planting specification - Other (See comments)

1 tree

Keates Road (KEATER), Cherry Hinton

Sgl/8 (146828) Birch (Chinese Red Barked) (Betula albosinensis 'Fascination') o/s 11/13

(///shops.cliff.proven)

PLOT Planting specification - Other (See comments)

1 tree

Kirkby Close (KIRKBC), West Chesterton

SgI/3 (420628) Sorbus (Swedish Whitebeam) (Sorbus x intermedia) opp 2

(///planet.caller.curving)

PLOT Planting specification - Other (See comments)

1 tree

Leete Road (LEETER), Cherry Hinton

SgI/2 (147948) Alder (Golden) (Alnus incana 'Aurea') o/s 65 (///await.foods.gifts)

PLOT Planting specification - Other (See comments)

1 tree

Lichfield Road (LICHFS), Coleridge

Sgl/1 (184600) Apple (Three Lobed Crab) (Malus trilobata) o/s 2-4 (///feared.maybe.voice)

GRUB Remove newly planted tree, take away any tree stakes and fill any holes with topsoil

1 tree

PLOT Planting specification - Other (See comments)

1 tree

Sql/18 (184632) Lime (Mongolian) (Tilia mongolica) opp 73-79 (///insist.deflection.vast)

PLOT Planting specification - Other (See comments)

1 tree

t4s1652340425D3V1M

Sgl/188 (185160) Apple (Crab Cv.) (Malus toringo 'Brouwers Beauty') o/s 127-129

(///cities.happy.slimy)

PLOT Planting specification - Other (See comments)

1 tree



ARBORICULTURAL WORKS ORDER

Sheet: 11 of 88

Site Instruction

Item Ref: 02145

Species/Work required Tree/Item code Quantity Maltsters Way (MALTSX), East Chesterton SgI/15 (047644) Pear (Callery Cv.) (Pyrus calleryana 'Chanticleer') r/o 3 Chapel St (///puff.news.elaborate) GRUB Remove newly planted tree, take away any tree stakes and fill any 1 tree holes with topsoil PLOT Planting specification - Other (See comments) 1 tree Midsummer Common (MIDSUD), Market Sorbus (Wild Service Tree) (Sorbus torminalis) just left of the cattle gate SqI/215 (545429) (///global.piper.craft) PLOT Planting specification - Other (See comments) 1 tree SPONS Sponsored Tree Planting Specification t4s ninja theory 1 tree i Mill End Road (MILLEO), Cherry Hinton SqI/3 (148836) Sorbus (Whitebeam Cv.) (Sorbus aria 'Majestica') o/s 33 (///lawn.share.direct) PLOT Planting specification - Other (See comments) 1 tree Moyne Close (MOYNEC), Kings Hedges SgI/3 (016412) Sorbus (Swedish Whitebeam) (Sorbus x intermedia) (///sing.transfers.planet) GRUB Remove newly planted tree, take away any tree stakes and fill any 1 tree holes with topsoil PLOT Planting specification - Other (See comments) 1 tree Norton Close (NORTOC), Abbey SqI/4 (160000) Pear (Callery Cv.) (Pyrus calleryana 'Chanticleer') (///mixed.traps.hers) PLOT Planting specification - Other (See comments) 1 tree Pear (Callery Cv.) (Pyrus calleryana 'Chanticleer') (///feel.riots.vouch) SgI/8 (160004) PLOT Planting specification - Other (See comments) 1 tree



ARBORICULTURAL WORKS ORDER

Sheet: 12 of 88

Site Instruction

Item Ref: 02145

1 tree

Tree/Item code Species/Work required Quantity Nuffield Road (NUFFIR), East Chesterton SqI/4 (048612) Maple (Caucasian) (Acer cappadocicum) opp school (///feeds.joins.blaze) GRUB Remove newly planted tree, take away any tree stakes and fill any 1 tree holes with topsoil PLOT Planting specification - Other (See comments) 1 tree Petersfield (PETERT), Petersfield Persian Ironwood (Cv.) (Parrotia persica 'Vanessa') (///drip.employ.elite) SqI/23 (529600) GRUB Remove newly planted tree, take away any tree stakes and fill any 1 tree holes with topsoil PLOT Planting specification - Other (See comments) 1 tree Peverel Close (PEVERC), Abbey Sql/30 (004312) Plane (Oriental) (Platanus orientalis) (///galaxy.loaded.chemistry) PLOT Planting specification - Other (See comments) 1 tree Queen Ediths Way (QUEENE), Queen Ediths Prunus (Japanese Cherry Cv.) (Prunus serrulata 'Sunset Boulevard') SgI/1.1 (328202) (///they.crowds.lists) PLOT Planting specification - Other (See comments) 1 tree SPONS Sponsored Tree Planting Specification t4s16944290863XCH2 1 tree Ramsden Square (RAMSDS), Kings Hedges Hazel (Turkish) (Corylus colurna) Ramsden Square near opposite 2a SgI/78 (231960) (///secret.caves.lonely) PLOT Planting specification - Other (See comments) 1 tree Rawlyn Close (RAWLYC), Abbey SgI/2 (019052) Birch (Chinese Red Barked) (Betula albosinensis 'Fascination') o/s 16 (///uses.feared.animal) GRUB Remove newly planted tree, take away any tree stakes and fill any 1 tree

holes with topsoil

PLOT Planting specification - Other (See comments)



ARBORICULTURAL WORKS ORDER

Sheet: 13 of 88

Site Instruction

Item Ref: 02145

1 tree

Tree/Item code	Species/Work required	Quantity
Rayson Way (RAYSC	DW), Abbey	
SgI/4 (019612)	Prunus (Japanese Cherry Cv.) (Prunus serrulata 'Sunset Boulevard') (grass adj
PLOT Plant	subway (///remain.island.cooks) ing specification - Other (See comments)	1 tree
Scotland Road (SCO	TLR), East Chesterton	
SgI/1 (049600)	Plane (Oriental Cv.) (Platanus orientalis 'Minaret') Verge opp Langdo	on Ho.
	(///sake.waving.woods) ove newly planted tree, take away any tree stakes and fill any with topsoil	1 tree
PLOT Plant	ing specification - Other (See comments) sored Tree Planting Specification t4s off plantform LH	1 tree 1 tree
t4s off plantfo		
Scotland Road Recr	eation Ground (SCOTLT), East Chesterton	
SgI/13 (530464) PLOT Plant	Lime (Large Leaf) (Tilia platyphyllos) (///stow.bump.code) ing specification - Other (See comments)	1 tree
Sheeps Green South	n (COEFEO), Newnham	
	Birch (Downy) (Betula pubescens) (///paying.ruins.noble) ing specification - Other (See comments) sored Tree Planting Specification t4s1694177212C3LUL	1 tree 1 tree
Shepherds Close (Sh	HEPHC), Cherry Hinton	
SgI/14 (151252)	Birch (Chinese Red Barked) (Betula albosinensis 'Fascination') o/s 1 (///crop.dragon.focus)	1
PLOT Plant	ing specification - Other (See comments)	1 tree
Sidney Farm Road (SIDNEF), Cherry Hinton	
SgI/1 (151400)	Lime (Silver Cv.) (Tilia tomentosa 'Brabant') s/o 1 Daws Cl	
DLOT Dlogs	(///entertainer.fish.fault)	1 troo

PLOT Planting specification - Other (See comments)



ARBORICULTURAL WORKS ORDER

Sheet: 14 of 88

Site Instruction

Item Ref: 02145

Tree/Item code Species/Work required Quantity

Silverwood Close (SILVEC), Abbey

Sgl/25 (028224) Pride of India (Common) (Koelreuteria paniculata) Silverwood close outside

53-52 (///than.panel.trash)

PLOT Planting specification - Other (See comments)

1 tree

Stanesfield Close (STANEC), Abbey

Sgl/4 (033200) Birch (Chinese Red Barked) (Betula albosinensis 'Fascination') s/o 17 S'field Rd

(///keeps.drank.sweep)

PLOT Planting specification - Other (See comments)

1 tree

Stanesfield Road (STANER), Abbey

Sgl/3 (033400) Thorn (Hybrid Cockspur) (Crataegus x lavallei) o/s 23 (///heave.newest.called)

PLOT Planting specification - Other (See comments) 1 tree

Sgl/6 (021208) Thorn (Hybrid Cockspur) (Crataegus x lavallei) opp 45 (///epic.pirate.glee)

PLOT Planting specification - Other (See comments) 1 tree

Sgl/15 (021252) Thorn (Hybrid Cockspur) (Crataegus x lavallei) o/s 30/32

(///sugars.brave.manual)

PLOT Planting specification - Other (See comments) 1 tree

SgI/32 (023388) Birch (Chinese Red Barked) (Betula albosinensis 'Fascination')

(///open.rise.forks)

PLOT Planting specification - Other (See comments) 1 tree

SgI/34 (023380) Birch (Chinese Red Barked) (Betula albosinensis 'Fascination')

(///softly.descended.robe)

PLOT Planting specification - Other (See comments) 1 tree

Sgl/35 (023384) Birch (Chinese Red Barked) (Betula albosinensis 'Fascination')

(///loft.visits.golf)

PLOT Planting specification - Other (See comments) 1 tree

Stourbridge Common Play Area (STOURE), Abbey

SgI/18 (800000) Lime (Small Leaved Cv.) (Tilia cordata 'Winter Orange') see map

(///slang.hits.activism)

PLOT Planting specification - Other (See comments) 1 tree

t4s 1639498024VLML0



ARBORICULTURAL WORKS ORDER

Sheet: 15 of 88

Site Instruction

Item Ref: 02145

Tree/Item code Species/Work required Quantity

Tavistock Road (TAVISR), Castle

Sql/11 (124896) Maple (Trident) (Acer buergerianum) (///exists.sock.dollar)

PLOT Planting specification - Other (See comments)

1 tree

Teversham Drift (TEVERE), Cherry Hinton

Sgl/212 (152844) Lime (Silver Cv.) (Tilia tomentosa 'Brabant') (///brick.wacky.closer)

PLOT Planting specification - Other (See comments)

1 tree

Trumpington Recreation Ground (TRUMPV), Trumpington

Sgl/39 (382228) Hop Hornbeam (European) (Ostrya carpinifolia) (///builds.dizzy.rivers)

PLOT Planting specification - Other (See comments)

1 tree

Walpole Road (WALPOR), Cherry Hinton

Sgl/172 (153368) Apple (Three Lobed Crab) (Malus trilobata) r/o 10-12 St Bede's Crescent

(///final.left.table)

PLOT Planting specification - Other (See comments)

1 tree

Whitehill Road (WHITER), Abbey

Sgl/21 (023300) Maple (Field Cv.) (Acer campestre 'Lienco') (///race.reds.bells)

PLOT Planting specification - Other (See comments)

1 tree

Whitehill Environmental Improvement Plan 2022

Sql/72 (023364) Birch (Chinese Red Barked) (Betula albosinensis 'Fascination') loksand5

(///colleague.smoke.firmly)

PLOT Planting specification - Other (See comments)

1 tree

Whitehill Environmental Improvement Plan 2022

Sgl/80 (023368) Birch (Chinese Red Barked) (Betula albosinensis 'Fascination') (///stole.lies.pits)

PLOT Planting specification - Other (See comments)

1 tree

Whitehill Environmental Improvement Plan 2022

SgI/81 (023372) Birch (Chinese Red Barked) (Betula albosinensis 'Fascination')

(///flash.ever.bucks)

PLOT Planting specification - Other (See comments)

1 tree

Whitehill Environmental Improvement Plan 2022



ARBORICULTURAL WORKS ORDER

Sheet: 16 of 88

Site Instruction

Matthew Magrath

Tree/Item code Species/Work required	Quantity
Sgl/83 (023376) Birch (Chinese Red Barked) (Betula albosinensis 'Fascination') (//broken.camps.global)	
PLOT Planting specification - Other (See comments)	1 tree
Whitehill Environmental Improvement Plan 2022	
Sgl/89 (023396) Birch (River) (Betula nigra) (///beam.sits.slurs) PLOT Planting specification - Other (See comments)	1 tree
Whitehill Environmental Improvement Plan 2022	
Sgl/90 (023424) Birch (River) (Betula nigra) (///follow.admire.winner) PLOT Planting specification - Other (See comments)	1 tree
Whitehill Environmental Improvement Plan 2022	
Sgl/107 (023436) Birch (River) (Betula nigra) (///rips.tags.change) PLOT Planting specification - Other (See comments)	1 tree
Whitehill Environmental Improvement Plan 2022	
SgI/108 (023440) Birch (River) (Betula nigra) (///lower.view.shovels) PLOT Planting specification - Other (See comments)	1 tree
Whitehill Environmental Improvement Plan 2022	
Sgl/112 (023476) Birch (River) (Betula nigra) (///took.edits.body) PLOT Planting specification - Other (See comments)	1 tree
Whitehill Environmental Improvement Plan 2022	
Sgl/115 (023472) Birch (River) (Betula nigra) (///supporter.guitar.table) PLOT Planting specification - Other (See comments)	1 tree
Whitehill Environmental Improvement Plan 2022	
Nycliffe Road (WYCLIR), Romsey	
SgI/10 (366228) Maple (Caucasian) (Acer cappadocicum) o/s 13 (///wooden.atc	om.bits)
PLOT Planting specification - Other (See comments)	1 tree
Contractor:	
	Issued by:



Sheet: 17 of 88

Item Ref: 02145



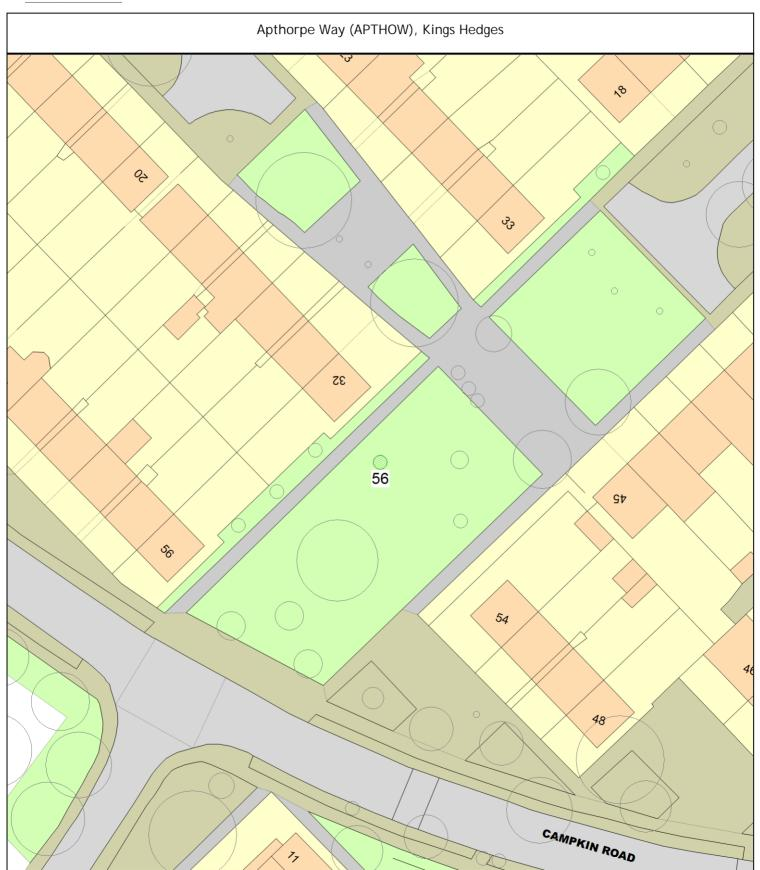
This map is reproduced from Ordnance Survey material with the permission of Her Majesty's Stationery Office (c) Crown copyright.

Unauthorised reproduction infringes Crown copyright and may lead to prosecution or civil proceedings." Cambridge City Council (Licence No. 100019730) 2006.



Sheet: 18 of 88

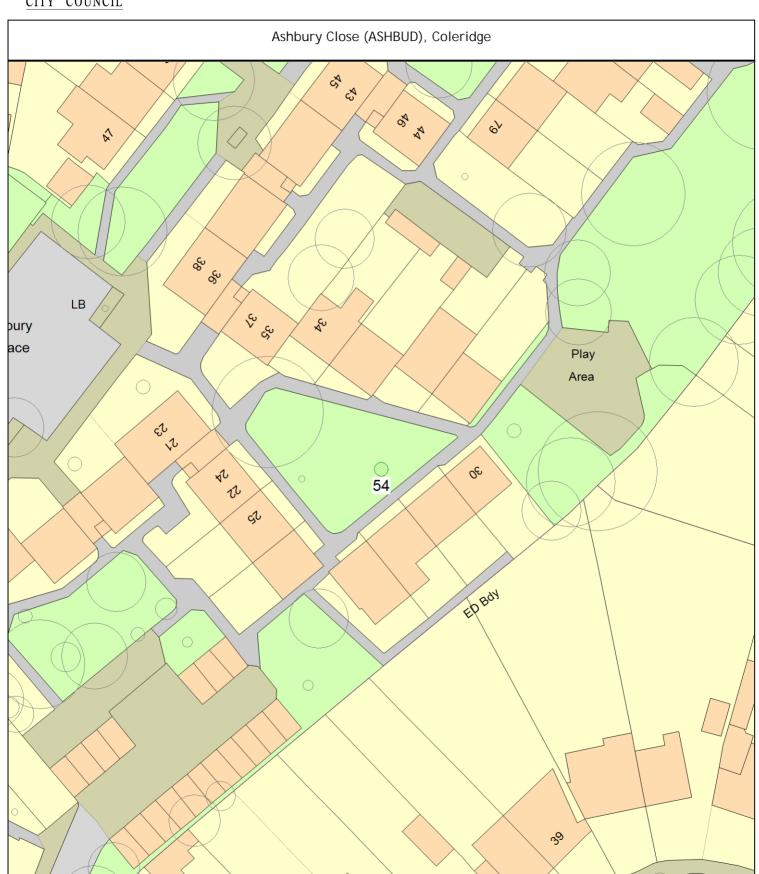
Item Ref: 02145



This map is reproduced from Ordnance Survey material with the permission of Her Majesty's Stationery Office (c) Crown copyright.
Unauthorised reproduction infringes Crown copyright and may lead to prosecution or civil proceedings." Cambridge City Council (Licence No. 100019730) 2006.



Sheet: 19 of 88



This map is reproduced from Ordnance Survey material with the permission of Her Majesty's Stationery Office (c) Crown copyright.
Unauthorised reproduction infringes Crown copyright and may lead to prosecution or civil proceedings." Cambridge City Council (Licence No. 100019730) 2006.



Sheet: 20 of 88



This map is reproduced from Ordnance Survey material with the permission of Her Majesty's Stationery Office (c) Crown copyright.
Unauthorised reproduction infringes Crown copyright and may lead to prosecution or civil proceedings." Cambridge City Council (Licence No. 100019730) 2006.



Sheet: 21 of 88

Item Ref: 02145



This map is reproduced from Ordnance Survey material with the permission of Her Majesty's Stationery Office (c) Crown copyright.
Unauthorised reproduction infringes Crown copyright and may lead to prosecution or civil proceedings." Cambridge City Council (Licence No. 100019730) 2006.



Sheet: 22 of 88



This map is reproduced from Ordnance Survey material with the permission of Her Majesty's Stationery Office (c) Crown copyright.
Unauthorised reproduction infringes Crown copyright and may lead to prosecution or civil proceedings." Cambridge City Council (Licence No. 100019730) 2006.



Sheet: 23 of 88

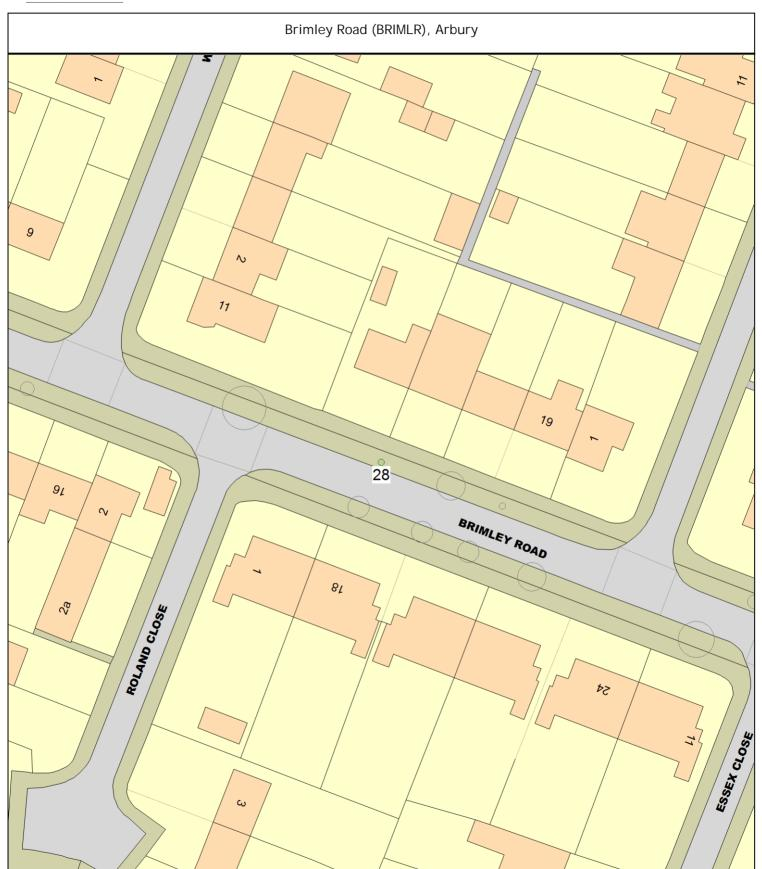
Item Ref: 02145

Brampton Road (BRAMPR), Romsey 38 [{20}]

This map is reproduced from Ordnance Survey material with the permission of Her Majesty's Stationery Office (c) Crown copyright.
Unauthorised reproduction infringes Crown copyright and may lead to prosecution or civil proceedings." Cambridge City Council (Licence No. 100019730) 2006.



Sheet: 24 of 88



This map is reproduced from Ordnance Survey material with the permission of Her Majesty's Stationery Office (c) Crown copyright.
Unauthorised reproduction infringes Crown copyright and may lead to prosecution or civil proceedings." Cambridge City Council (Licence No. 100019730) 2006.



Sheet: 25 of 88



This map is reproduced from Ordnance Survey material with the permission of Her Majesty's Stationery Office (c) Crown copyright.
Unauthorised reproduction infringes Crown copyright and may lead to prosecution or civil proceedings." Cambridge City Council (Licence No. 100019730) 2006.



Sheet: 26 of 88



This map is reproduced from Ordnance Survey material with the permission of Her Majesty's Stationery Office (c) Crown copyright.
Unauthorised reproduction infringes Crown copyright and may lead to prosecution or civil proceedings." Cambridge City Council (Licence No. 100019730) 2006.



Sheet: 27 of 88



This map is reproduced from Ordnance Survey material with the permission of Her Majesty's Stationery Office (c) Crown copyright.
Unauthorised reproduction infringes Crown copyright and may lead to prosecution or civil proceedings." Cambridge City Council (Licence No. 100019730) 2006.



Sheet: 28 of 88



This map is reproduced from Ordnance Survey material with the permission of Her Majesty's Stationery Office (c) Crown copyright.
Unauthorised reproduction infringes Crown copyright and may lead to prosecution or civil proceedings." Cambridge City Council (Licence No. 100019730) 2006.



Sheet: 29 of 88



This map is reproduced from Ordnance Survey material with the permission of Her Majesty's Stationery Office (c) Crown copyright.
Unauthorised reproduction infringes Crown copyright and may lead to prosecution or civil proceedings." Cambridge City Council (Licence No. 100019730) 2006.



Sheet: 30 of 88

Item Ref: 02145



This map is reproduced from Ordnance Survey material with the permission of Her Majesty's Stationery Office (c) Crown copyright.
Unauthorised reproduction infringes Crown copyright and may lead to prosecution or civil proceedings." Cambridge City Council (Licence No. 100019730) 2006.



Sheet: 31 of 88



This map is reproduced from Ordnance Survey material with the permission of Her Majesty's Stationery Office (c) Crown copyright.
Unauthorised reproduction infringes Crown copyright and may lead to prosecution or civil proceedings." Cambridge City Council (Licence No. 100019730) 2006.



Sheet: 32 of 88

Item Ref: 02145

Christs Pieces (CHRISQ), Market 78 Christ's Pieces 50 Bowling Green

This map is reproduced from Ordnance Survey material with the permission of Her Majesty's Stationery Office (c) Crown copyright.
Unauthorised reproduction infringes Crown copyright and may lead to prosecution or civil proceedings." Cambridge City Council (Licence No. 100019730) 2006.



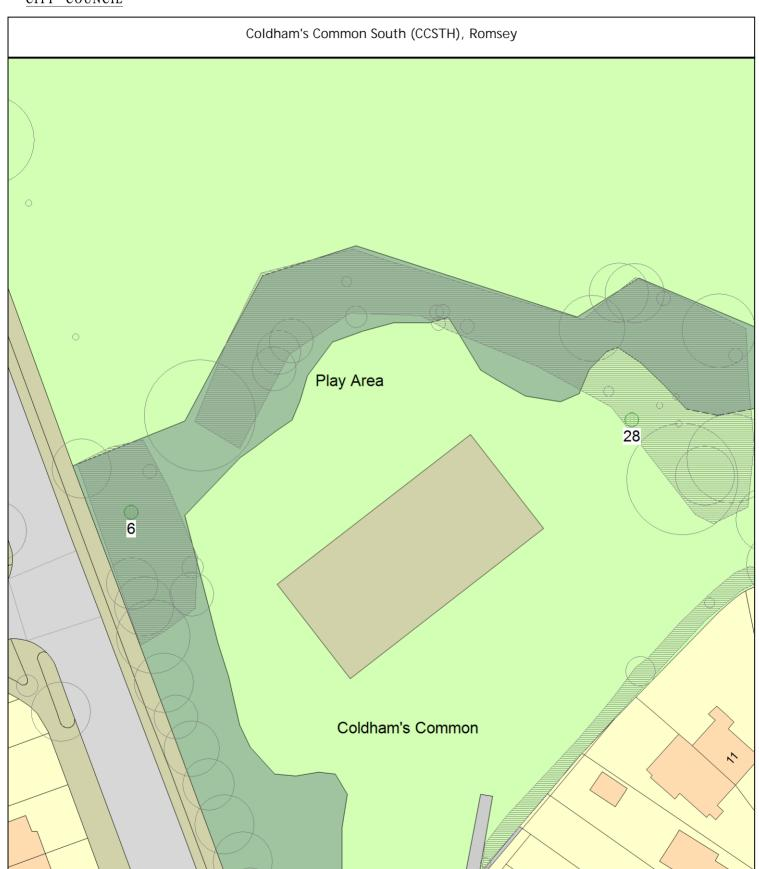
Sheet: 33 of 88



This map is reproduced from Ordnance Survey material with the permission of Her Majesty's Stationery Office (c) Crown copyright.
Unauthorised reproduction infringes Crown copyright and may lead to prosecution or civil proceedings." Cambridge City Council (Licence No. 100019730) 2006.



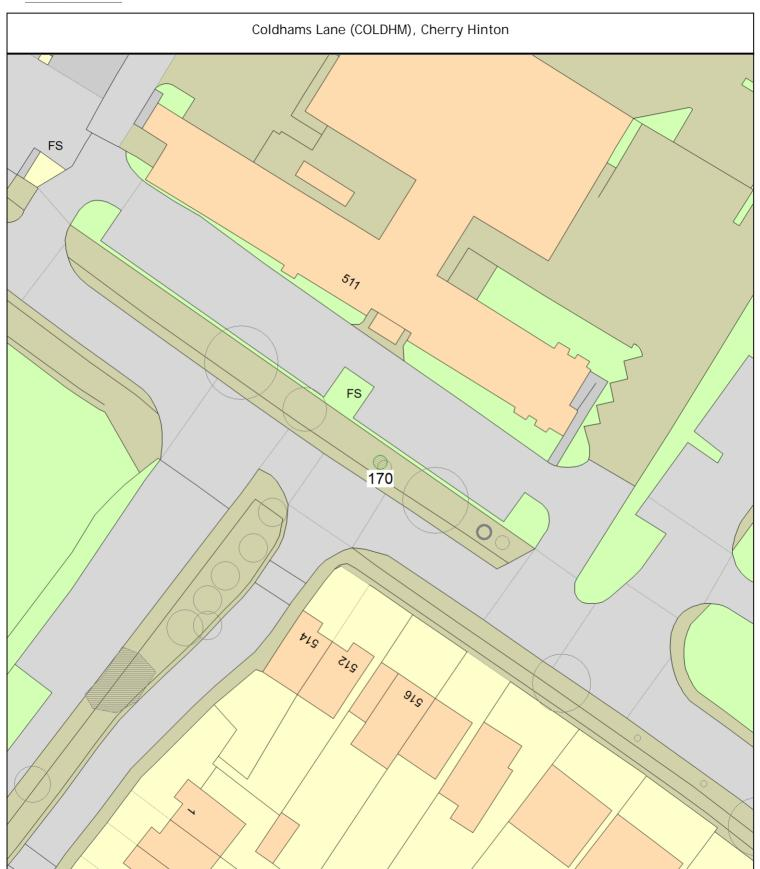
Sheet: 34 of 88



This map is reproduced from Ordnance Survey material with the permission of Her Majesty's Stationery Office (c) Crown copyright.
Unauthorised reproduction infringes Crown copyright and may lead to prosecution or civil proceedings." Cambridge City Council (Licence No. 100019730) 2006.



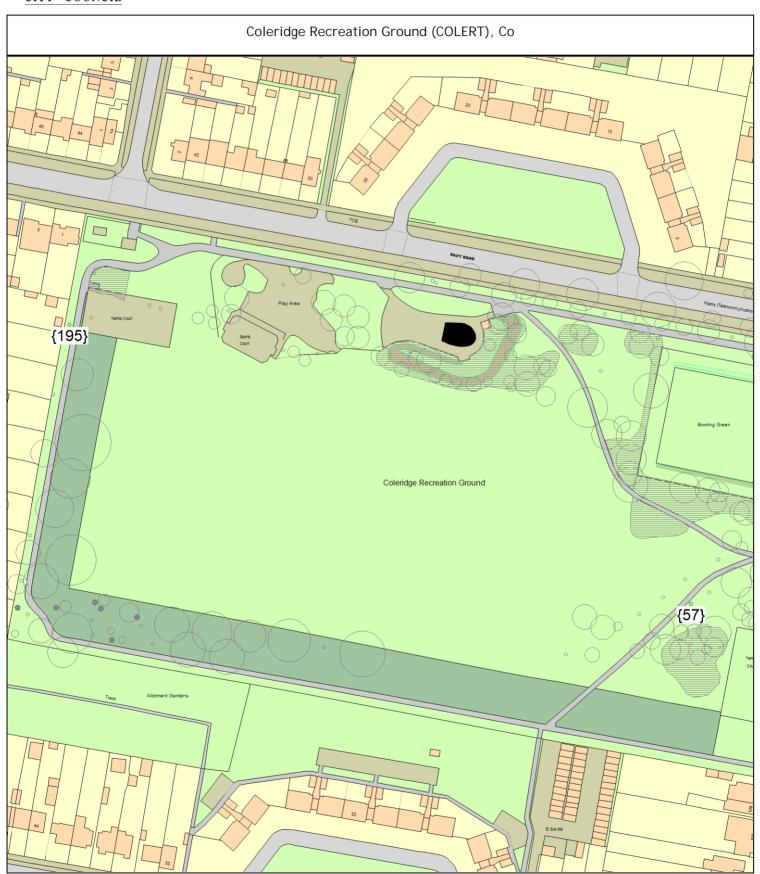
Sheet: 35 of 88



This map is reproduced from Ordnance Survey material with the permission of Her Majesty's Stationery Office (c) Crown copyright.
Unauthorised reproduction infringes Crown copyright and may lead to prosecution or civil proceedings." Cambridge City Council (Licence No. 100019730) 2006.



Sheet: 36 of 88

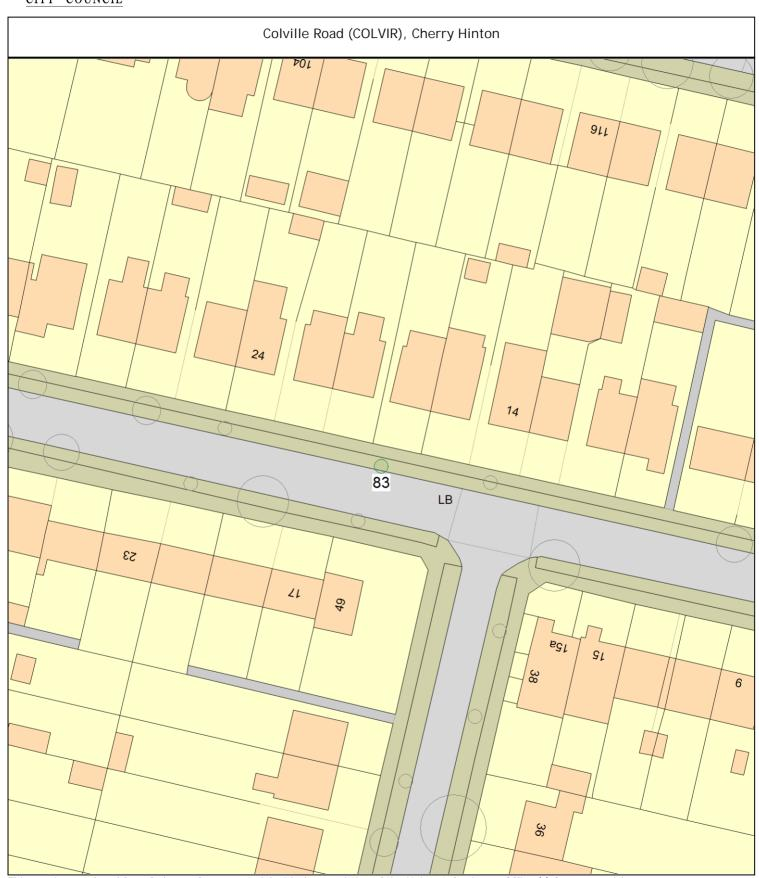


This map is reproduced from Ordnance Survey material with the permission of Her Majesty's Stationery Office (c) Crown copyright.
Unauthorised reproduction infringes Crown copyright and may lead to prosecution or civil proceedings." Cambridge City Council (Licence No. 100019730) 2006.



Sheet: 37 of 88

Item Ref: 02145



This map is reproduced from Ordnance Survey material with the permission of Her Majesty's Stationery Office (c) Crown copyright.
Unauthorised reproduction infringes Crown copyright and may lead to prosecution or civil proceedings." Cambridge City Council (Licence No. 100019730) 2006.



Sheet: 38 of 88



This map is reproduced from Ordnance Survey material with the permission of Her Majesty's Stationery Office (c) Crown copyright.
Unauthorised reproduction infringes Crown copyright and may lead to prosecution or civil proceedings." Cambridge City Council (Licence No. 100019730) 2006.



Sheet: 39 of 88



This map is reproduced from Ordnance Survey material with the permission of Her Majesty's Stationery Office (c) Crown copyright.
Unauthorised reproduction infringes Crown copyright and may lead to prosecution or civil proceedings." Cambridge City Council (Licence No. 100019730) 2006.



Sheet: 40 of 88



This map is reproduced from Ordnance Survey material with the permission of Her Majesty's Stationery Office (c) Crown copyright.
Unauthorised reproduction infringes Crown copyright and may lead to prosecution or civil proceedings." Cambridge City Council (Licence No. 100019730) 2006.



Sheet: 41 of 88

Item Ref: 02145



This map is reproduced from Ordnance Survey material with the permission of Her Majesty's Stationery Office (c) Crown copyright.
Unauthorised reproduction infringes Crown copyright and may lead to prosecution or civil proceedings." Cambridge City Council (Licence No. 100019730) 2006.



Sheet: 42 of 88

Item Ref: 02145

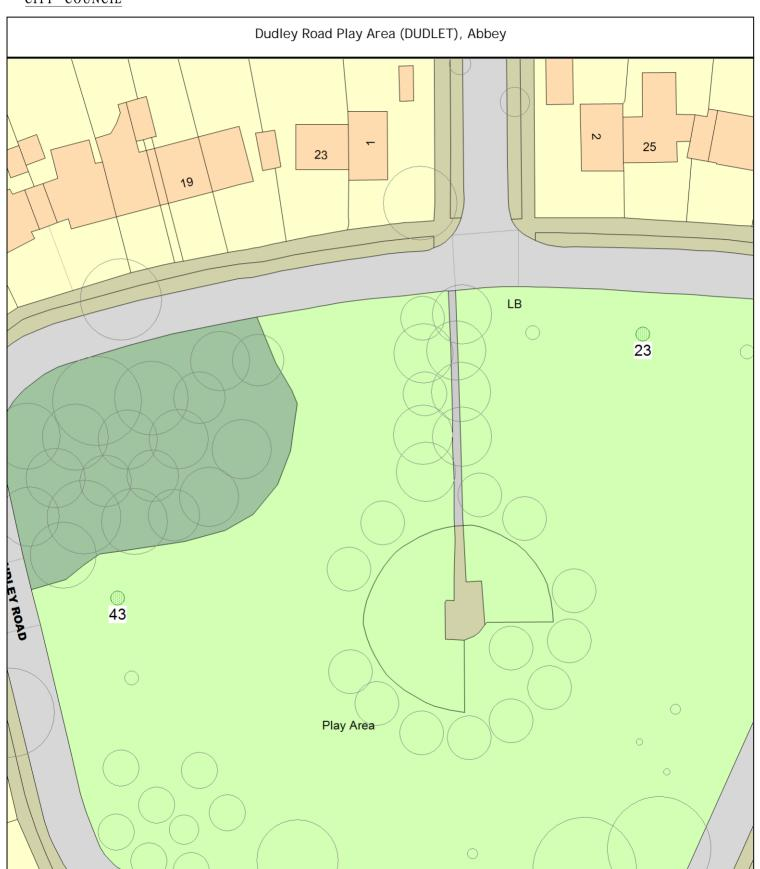


This map is reproduced from Ordnance Survey material with the permission of Her Majesty's Stationery Office (c) Crown copyright.

Unauthorised reproduction infringes Crown copyright and may lead to prosecution or civil proceedings." Cambridge City Council (Licence No. 100019730) 2006.



Sheet: 43 of 88



This map is reproduced from Ordnance Survey material with the permission of Her Majesty's Stationery Office (c) Crown copyright.

Unauthorised reproduction infringes Crown copyright and may lead to prosecution or civil proceedings." Cambridge City Council (Licence No. 100019730) 2006.



Sheet: 44 of 88



This map is reproduced from Ordnance Survey material with the permission of Her Majesty's Stationery Office (c) Crown copyright.
Unauthorised reproduction infringes Crown copyright and may lead to prosecution or civil proceedings." Cambridge City Council (Licence No. 100019730) 2006.



Sheet: 45 of 88

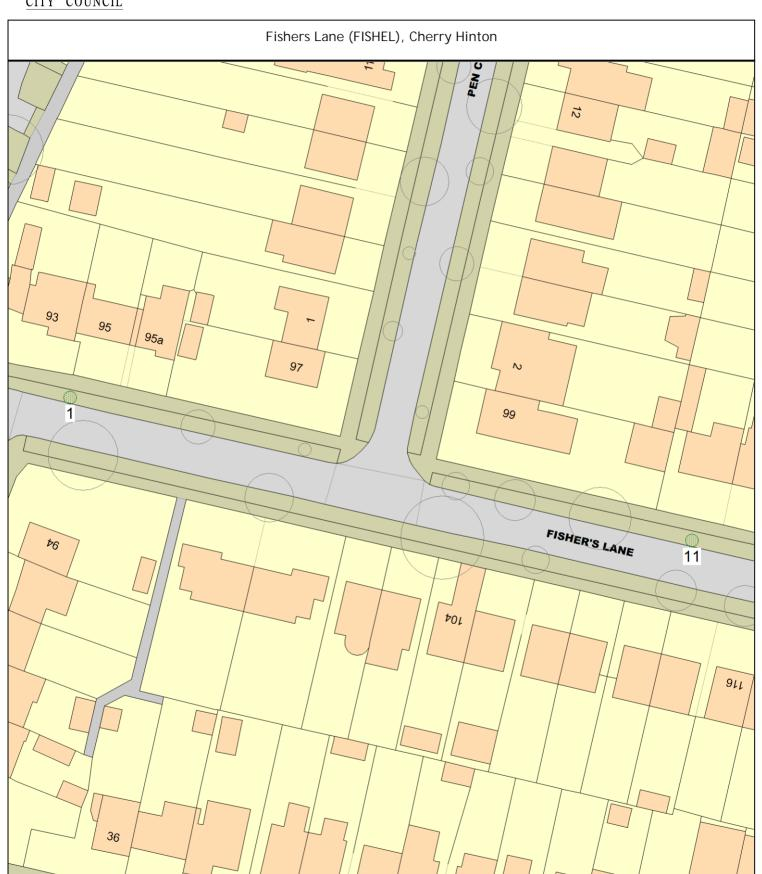


This map is reproduced from Ordnance Survey material with the permission of Her Majesty's Stationery Office (c) Crown copyright.
Unauthorised reproduction infringes Crown copyright and may lead to prosecution or civil proceedings." Cambridge City Council (Licence No. 100019730) 2006.



Sheet: 46 of 88

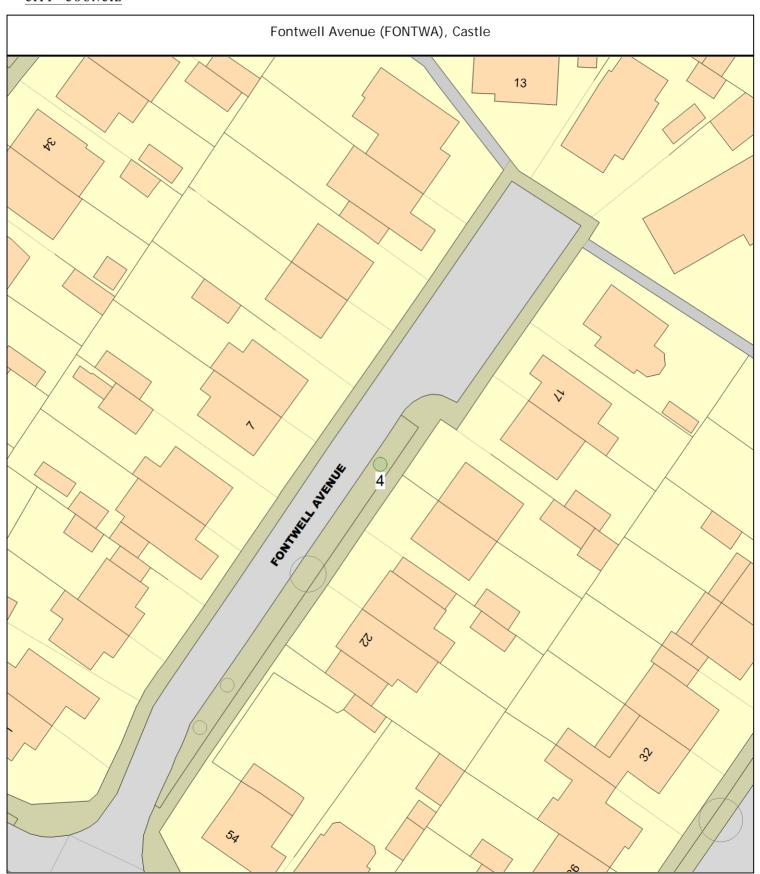
Item Ref: 02145



This map is reproduced from Ordnance Survey material with the permission of Her Majesty's Stationery Office (c) Crown copyright.
Unauthorised reproduction infringes Crown copyright and may lead to prosecution or civil proceedings." Cambridge City Council (Licence No. 100019730) 2006.



Sheet: 47 of 88



This map is reproduced from Ordnance Survey material with the permission of Her Majesty's Stationery Office (c) Crown copyright.

Unauthorised reproduction infringes Crown copyright and may lead to prosecution or civil proceedings." Cambridge City Council (Licence No. 100019730) 2006.



Sheet: 48 of 88



This map is reproduced from Ordnance Survey material with the permission of Her Majesty's Stationery Office (c) Crown copyright.
Unauthorised reproduction infringes Crown copyright and may lead to prosecution or civil proceedings." Cambridge City Council (Licence No. 100019730) 2006.



Sheet: 49 of 88

Item Ref: 02145



This map is reproduced from Ordnance Survey material with the permission of Her Majesty's Stationery Office (c) Crown copyright.
Unauthorised reproduction infringes Crown copyright and may lead to prosecution or civil proceedings." Cambridge City Council (Licence No. 100019730) 2006.



Sheet: 50 of 88

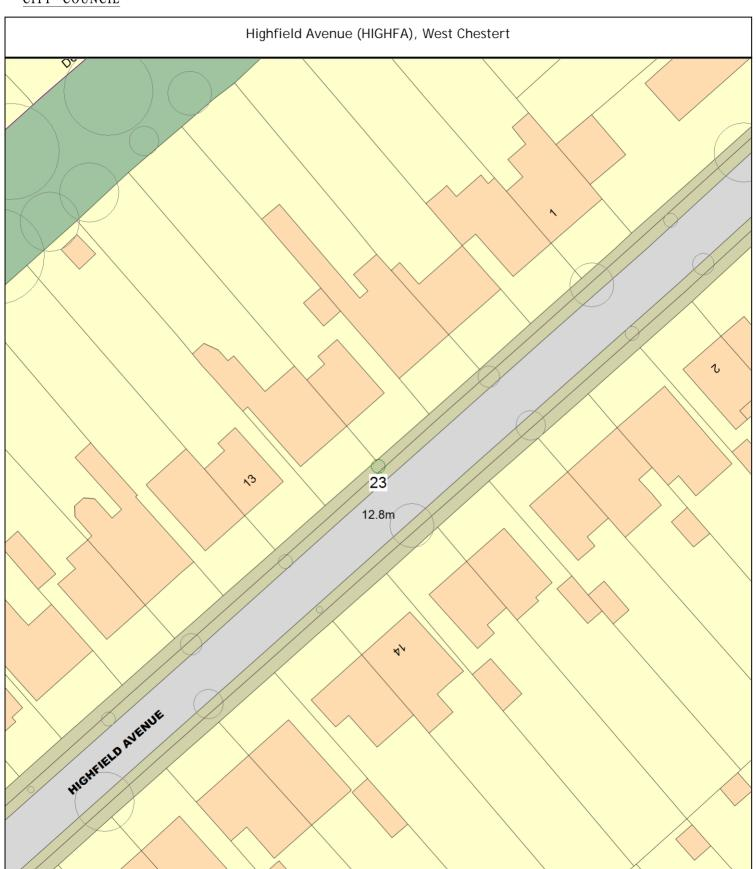


This map is reproduced from Ordnance Survey material with the permission of Her Majesty's Stationery Office (c) Crown copyright.
Unauthorised reproduction infringes Crown copyright and may lead to prosecution or civil proceedings." Cambridge City Council (Licence No. 100019730) 2006.



Sheet: 51 of 88

Item Ref: 02145



This map is reproduced from Ordnance Survey material with the permission of Her Majesty's Stationery Office (c) Crown copyright.
Unauthorised reproduction infringes Crown copyright and may lead to prosecution or civil proceedings." Cambridge City Council (Licence No. 100019730) 2006.



Sheet: 52 of 88



This map is reproduced from Ordnance Survey material with the permission of Her Majesty's Stationery Office (c) Crown copyright.
Unauthorised reproduction infringes Crown copyright and may lead to prosecution or civil proceedings." Cambridge City Council (Licence No. 100019730) 2006.



Sheet: 53 of 88



This map is reproduced from Ordnance Survey material with the permission of Her Majesty's Stationery Office (c) Crown copyright.
Unauthorised reproduction infringes Crown copyright and may lead to prosecution or civil proceedings." Cambridge City Council (Licence No. 100019730) 2006.



Sheet: 54 of 88

Item Ref: 02145

Howard Road (HOWARR), Abbey 28 90

This map is reproduced from Ordnance Survey material with the permission of Her Majesty's Stationery Office (c) Crown copyright.

Unauthorised reproduction infringes Crown copyright and may lead to prosecution or civil proceedings." Cambridge City Council (Licence No. 100019730) 2006.



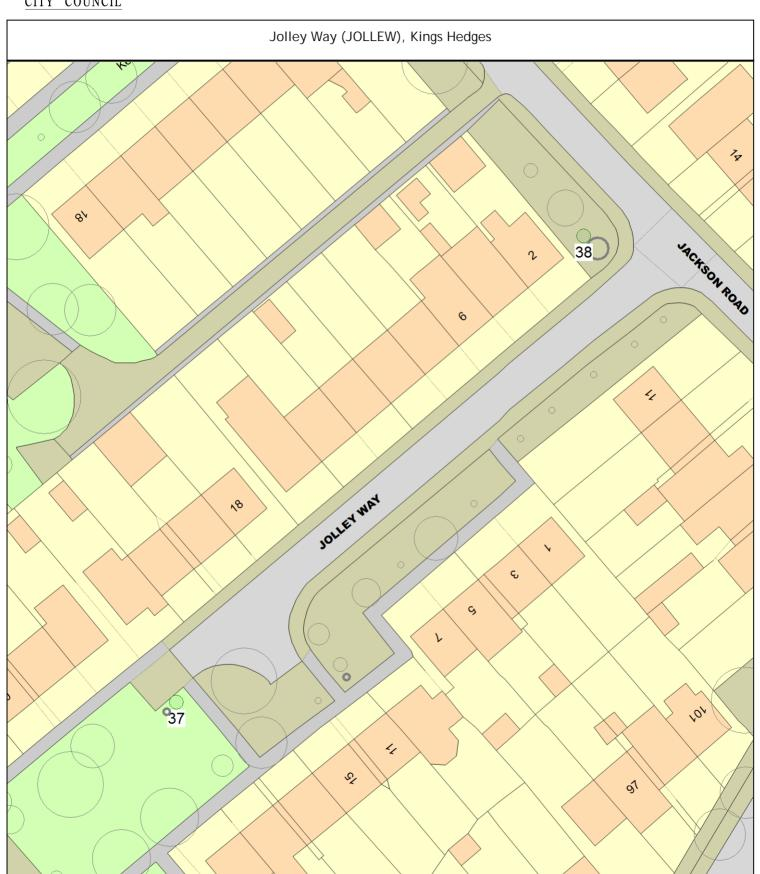
Sheet: 55 of 88



This map is reproduced from Ordnance Survey material with the permission of Her Majesty's Stationery Office (c) Crown copyright.
Unauthorised reproduction infringes Crown copyright and may lead to prosecution or civil proceedings." Cambridge City Council (Licence No. 100019730) 2006.



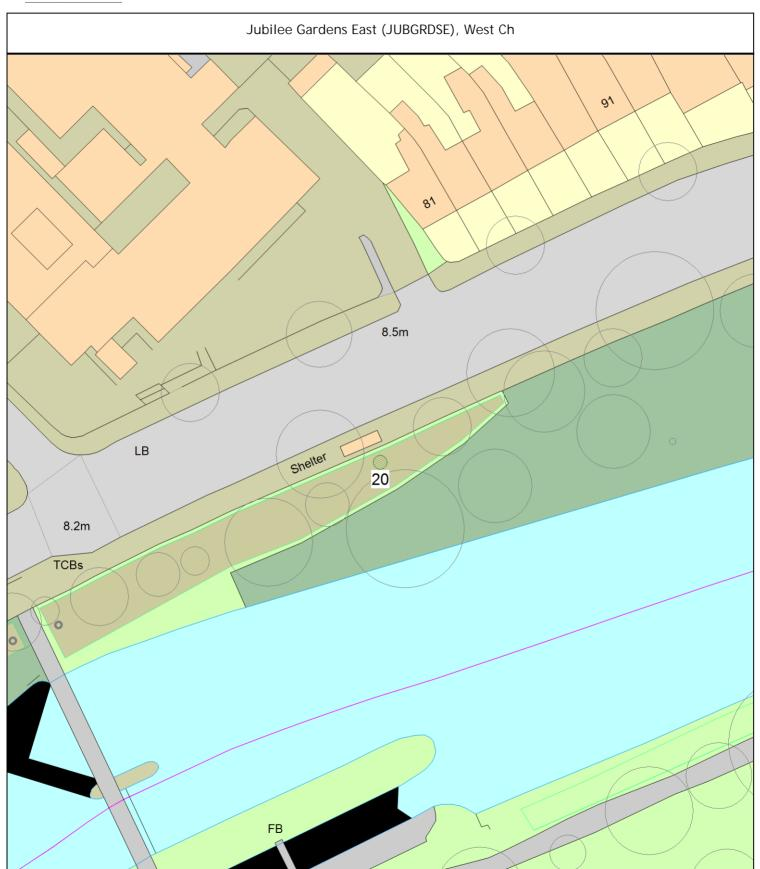
Sheet: 56 of 88



This map is reproduced from Ordnance Survey material with the permission of Her Majesty's Stationery Office (c) Crown copyright.
Unauthorised reproduction infringes Crown copyright and may lead to prosecution or civil proceedings." Cambridge City Council (Licence No. 100019730) 2006.



Sheet: 57 of 88



This map is reproduced from Ordnance Survey material with the permission of Her Majesty's Stationery Office (c) Crown copyright.
Unauthorised reproduction infringes Crown copyright and may lead to prosecution or civil proceedings." Cambridge City Council (Licence No. 100019730) 2006.



Sheet: 58 of 88

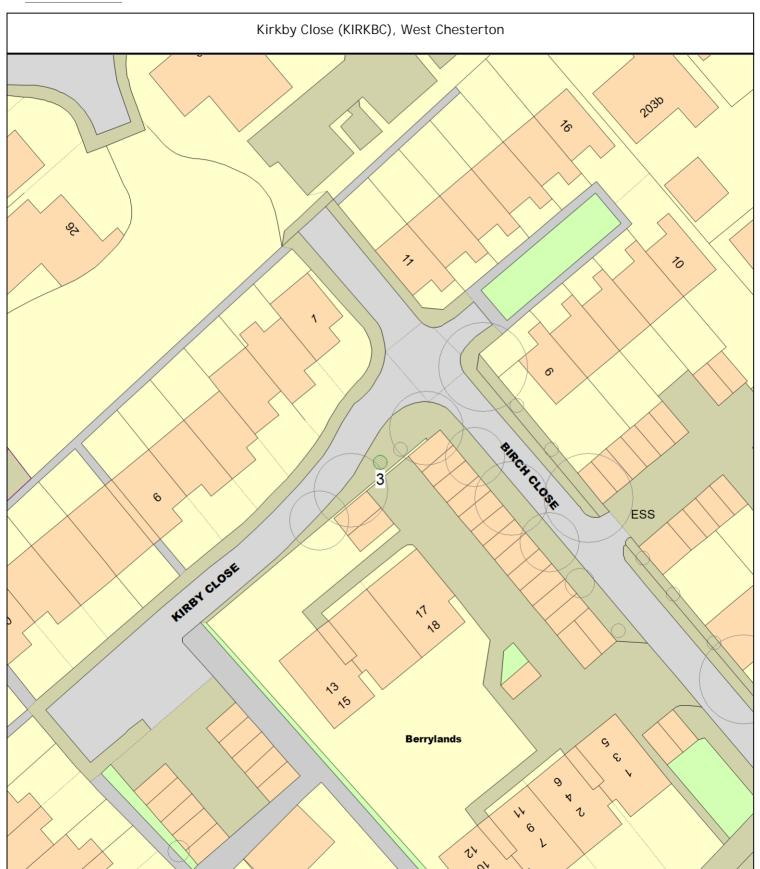


This map is reproduced from Ordnance Survey material with the permission of Her Majesty's Stationery Office (c) Crown copyright.
Unauthorised reproduction infringes Crown copyright and may lead to prosecution or civil proceedings." Cambridge City Council (Licence No. 100019730) 2006.



Sheet: 59 of 88

Item Ref: 02145



This map is reproduced from Ordnance Survey material with the permission of Her Majesty's Stationery Office (c) Crown copyright.

Unauthorised reproduction infringes Crown copyright and may lead to prosecution or civil proceedings." Cambridge City Council (Licence No. 100019730) 2006.



Sheet: 60 of 88



This map is reproduced from Ordnance Survey material with the permission of Her Majesty's Stationery Office (c) Crown copyright.
Unauthorised reproduction infringes Crown copyright and may lead to prosecution or civil proceedings." Cambridge City Council (Licence No. 100019730) 2006.



Sheet: 61 of 88

Item Ref: 02145

Lichfield Road (LICHFS), Coleridge 18 {188}

This map is reproduced from Ordnance Survey material with the permission of Her Majesty's Stationery Office (c) Crown copyright.

Unauthorised reproduction infringes Crown copyright and may lead to prosecution or civil proceedings." Cambridge City Council (Licence No. 100019730) 2006.



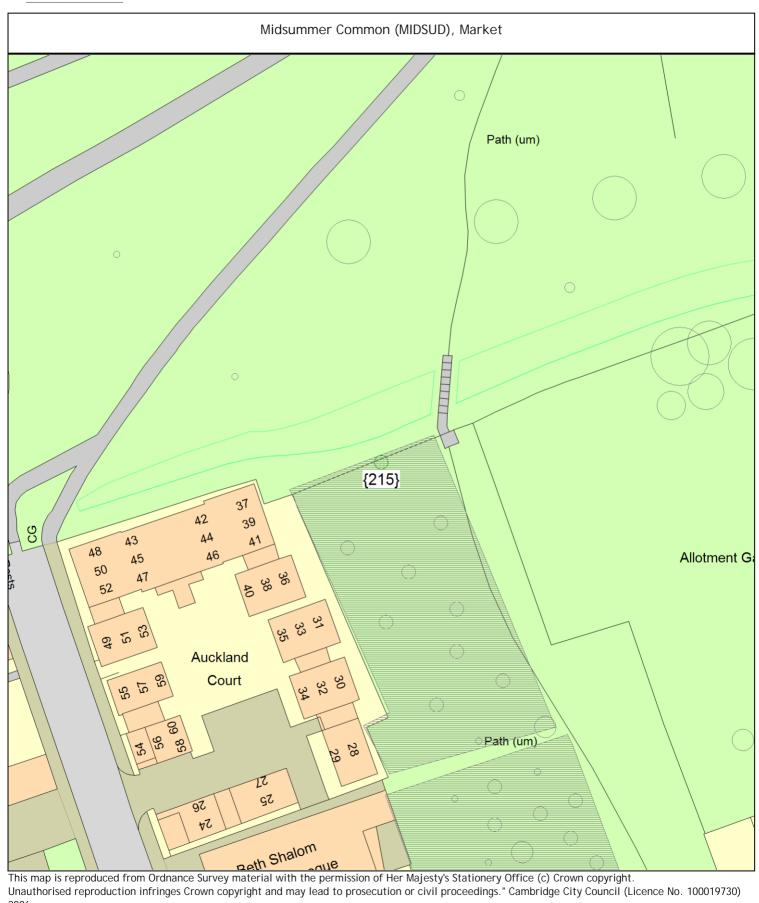
Sheet: 62 of 88



This map is reproduced from Ordnance Survey material with the permission of Her Majesty's Stationery Office (c) Crown copyright.
Unauthorised reproduction infringes Crown copyright and may lead to prosecution or civil proceedings." Cambridge City Council (Licence No. 100019730) 2006.



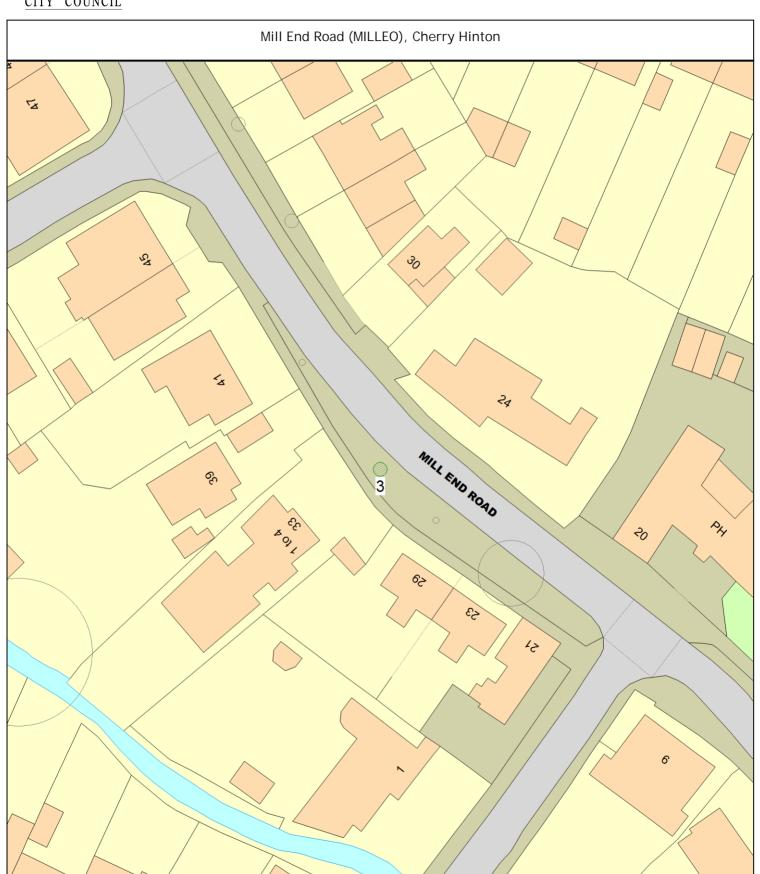
Sheet: 63 of 88



2006.



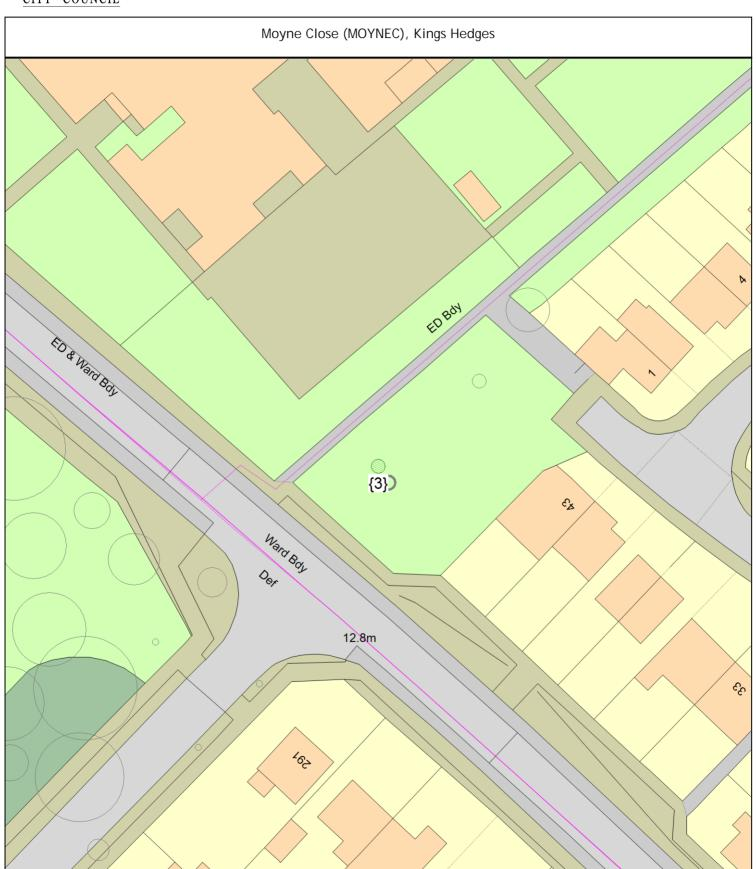
Sheet: 64 of 88



This map is reproduced from Ordnance Survey material with the permission of Her Majesty's Stationery Office (c) Crown copyright.
Unauthorised reproduction infringes Crown copyright and may lead to prosecution or civil proceedings." Cambridge City Council (Licence No. 100019730) 2006.



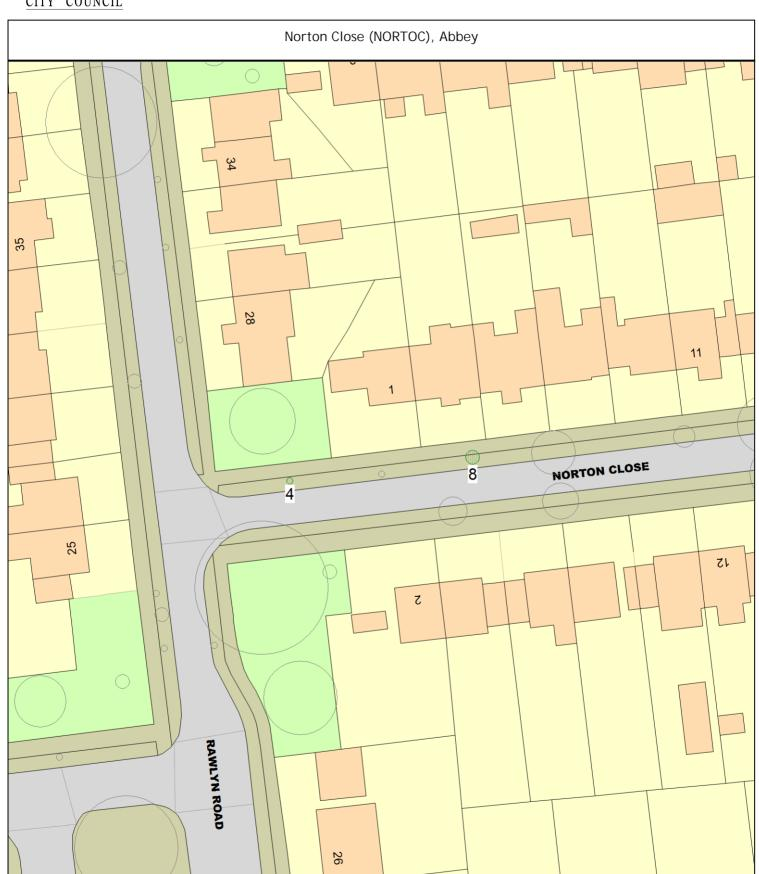
Sheet: 65 of 88



This map is reproduced from Ordnance Survey material with the permission of Her Majesty's Stationery Office (c) Crown copyright.
Unauthorised reproduction infringes Crown copyright and may lead to prosecution or civil proceedings." Cambridge City Council (Licence No. 100019730) 2006.



Sheet: 66 of 88



This map is reproduced from Ordnance Survey material with the permission of Her Majesty's Stationery Office (c) Crown copyright.
Unauthorised reproduction infringes Crown copyright and may lead to prosecution or civil proceedings." Cambridge City Council (Licence No. 100019730) 2006.



Sheet: 67 of 88



This map is reproduced from Ordnance Survey material with the permission of Her Majesty's Stationery Office (c) Crown copyright.
Unauthorised reproduction infringes Crown copyright and may lead to prosecution or civil proceedings." Cambridge City Council (Licence No. 100019730) 2006.



Sheet: 68 of 88



This map is reproduced from Ordnance Survey material with the permission of Her Majesty's Stationery Office (c) Crown copyright.
Unauthorised reproduction infringes Crown copyright and may lead to prosecution or civil proceedings." Cambridge City Council (Licence No. 100019730) 2006.



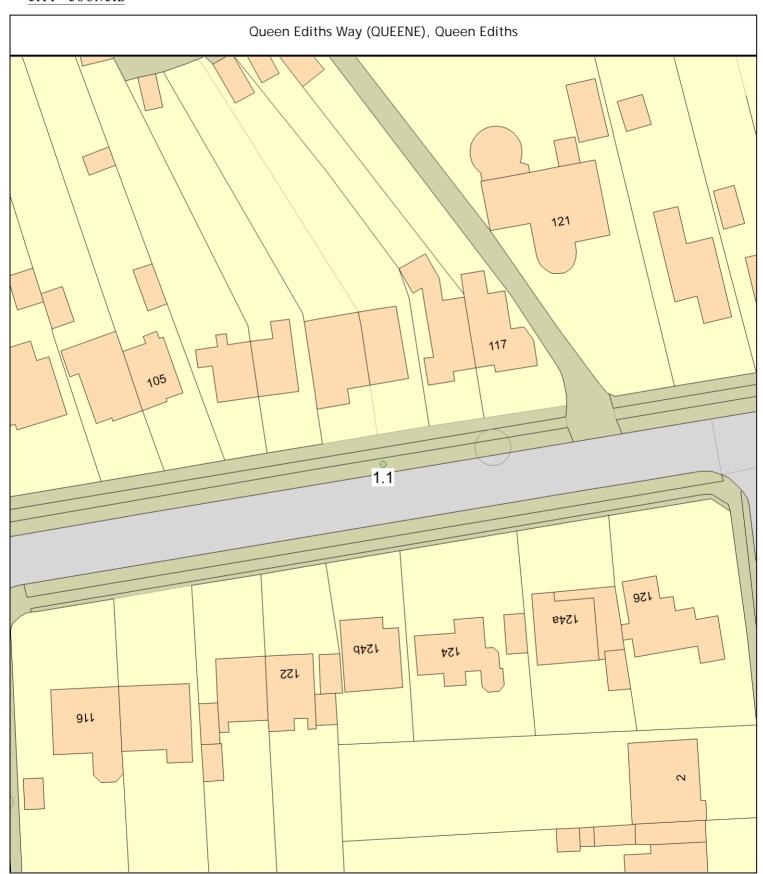
Sheet: 69 of 88



This map is reproduced from Ordnance Survey material with the permission of Her Majesty's Stationery Office (c) Crown copyright.
Unauthorised reproduction infringes Crown copyright and may lead to prosecution or civil proceedings." Cambridge City Council (Licence No. 100019730) 2006.



Sheet: 70 of 88

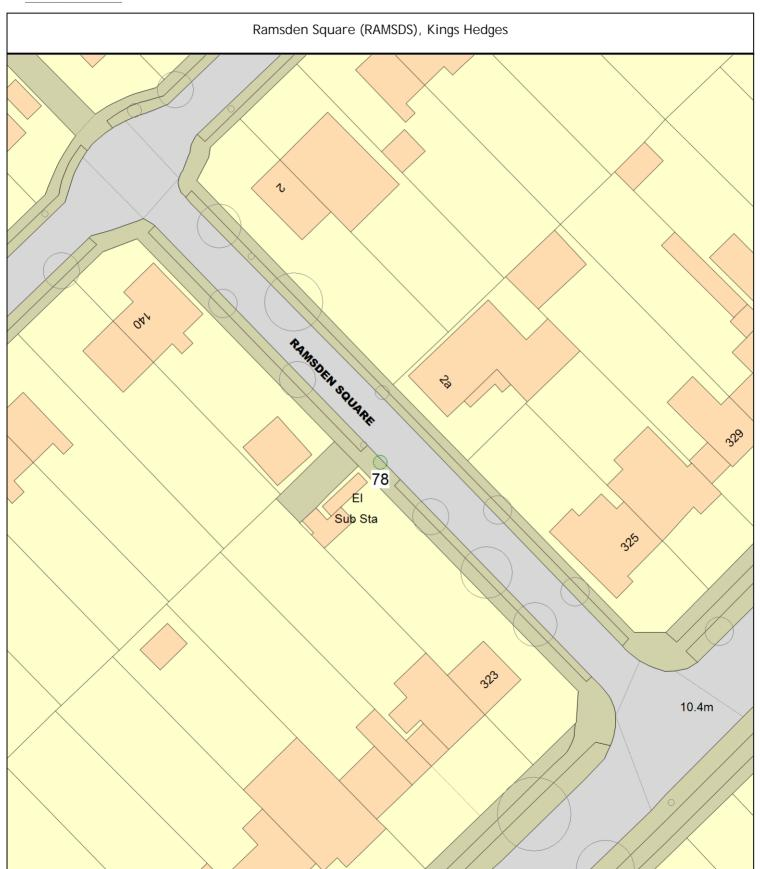


This map is reproduced from Ordnance Survey material with the permission of Her Majesty's Stationery Office (c) Crown copyright.
Unauthorised reproduction infringes Crown copyright and may lead to prosecution or civil proceedings." Cambridge City Council (Licence No. 100019730) 2006.



Sheet: 71 of 88

Item Ref: 02145





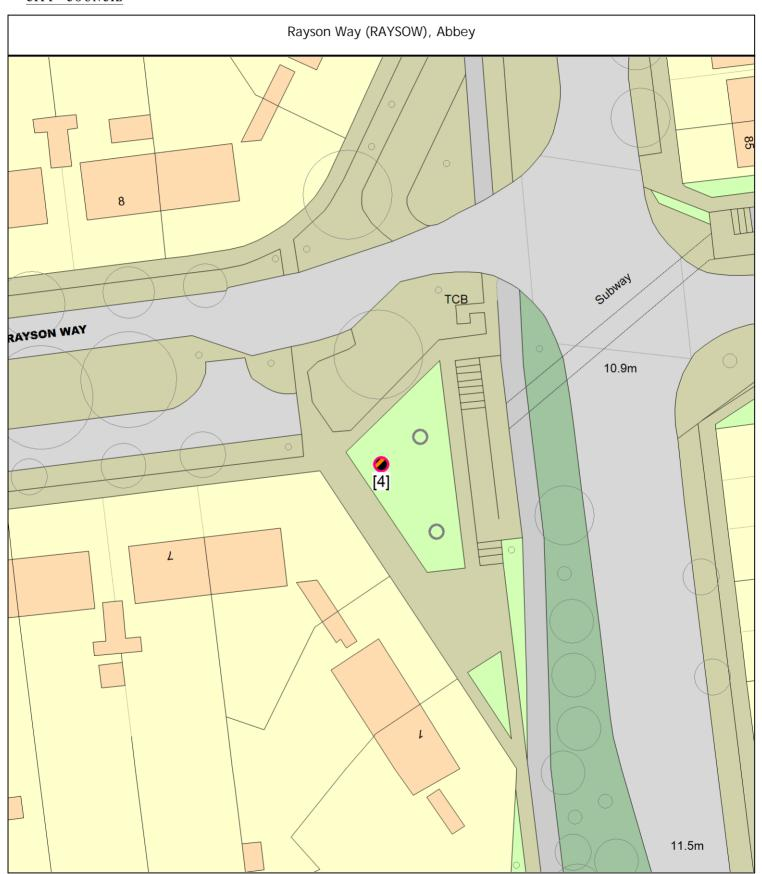
Sheet: 72 of 88



This map is reproduced from Ordnance Survey material with the permission of Her Majesty's Stationery Office (c) Crown copyright.
Unauthorised reproduction infringes Crown copyright and may lead to prosecution or civil proceedings." Cambridge City Council (Licence No. 100019730) 2006.



Sheet: 73 of 88



This map is reproduced from Ordnance Survey material with the permission of Her Majesty's Stationery Office (c) Crown copyright.
Unauthorised reproduction infringes Crown copyright and may lead to prosecution or civil proceedings." Cambridge City Council (Licence No. 100019730) 2006.



Sheet: 74 of 88

Item Ref: 02145





Sheet: 75 of 88



This map is reproduced from Ordnance Survey material with the permission of Her Majesty's Stationery Office (c) Crown copyright.
Unauthorised reproduction infringes Crown copyright and may lead to prosecution or civil proceedings." Cambridge City Council (Licence No. 100019730) 2006.



Sheet: 76 of 88

Item Ref: 02145

Sheeps Green South (COEFEO), Newnham {27} 7.0m Swimming Pool

This map is reproduced from Ordnance Survey material with the permission of Her Majesty's Stationery Office (c) Crown copyright.
Unauthorised reproduction infringes Crown copyright and may lead to prosecution or civil proceedings." Cambridge City Council (Licence No. 100019730) 2006.



Sheet: 77 of 88



This map is reproduced from Ordnance Survey material with the permission of Her Majesty's Stationery Office (c) Crown copyright.
Unauthorised reproduction infringes Crown copyright and may lead to prosecution or civil proceedings." Cambridge City Council (Licence No. 100019730) 2006.



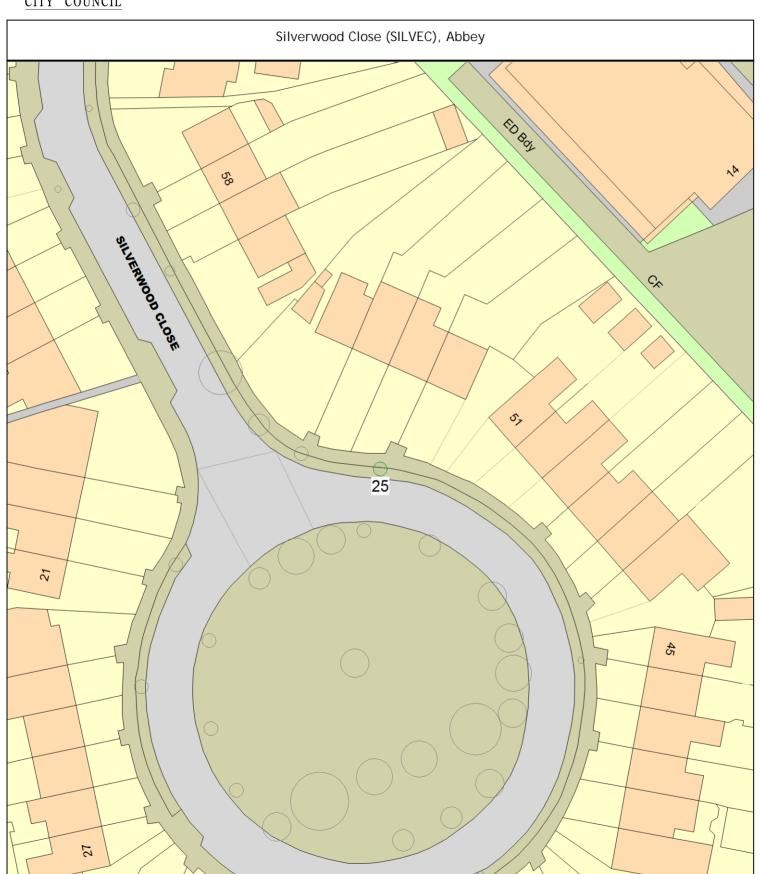
Sheet: 78 of 88

Item Ref: 02145





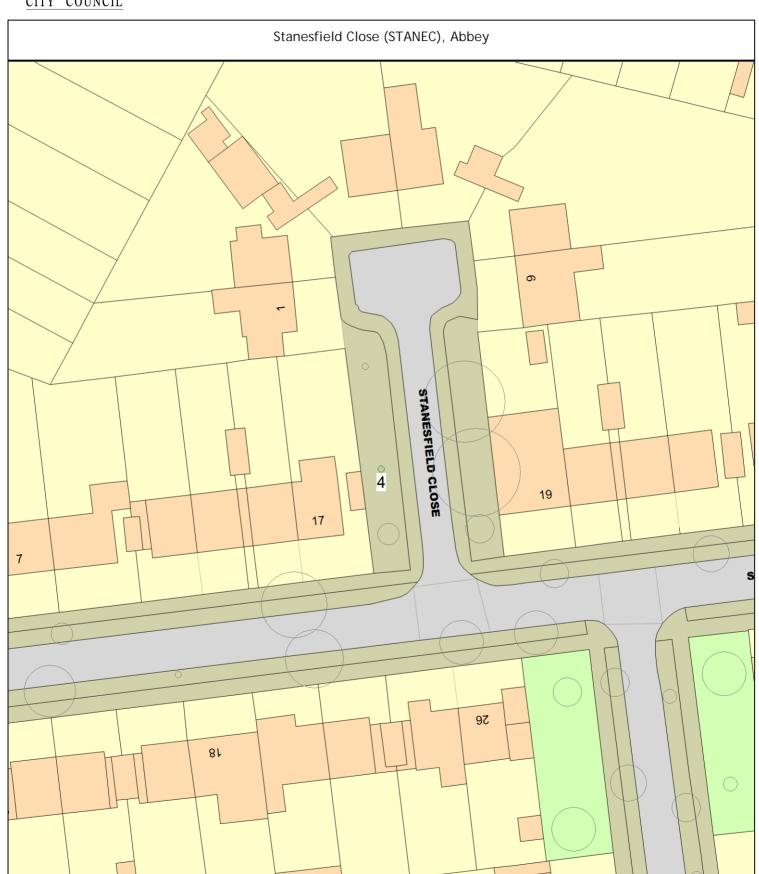
Sheet: 79 of 88



This map is reproduced from Ordnance Survey material with the permission of Her Majesty's Stationery Office (c) Crown copyright.
Unauthorised reproduction infringes Crown copyright and may lead to prosecution or civil proceedings." Cambridge City Council (Licence No. 100019730) 2006.



Sheet: 80 of 88



This map is reproduced from Ordnance Survey material with the permission of Her Majesty's Stationery Office (c) Crown copyright.
Unauthorised reproduction infringes Crown copyright and may lead to prosecution or civil proceedings." Cambridge City Council (Licence No. 100019730) 2006.



Sheet: 81 of 88

Item Ref: 02145

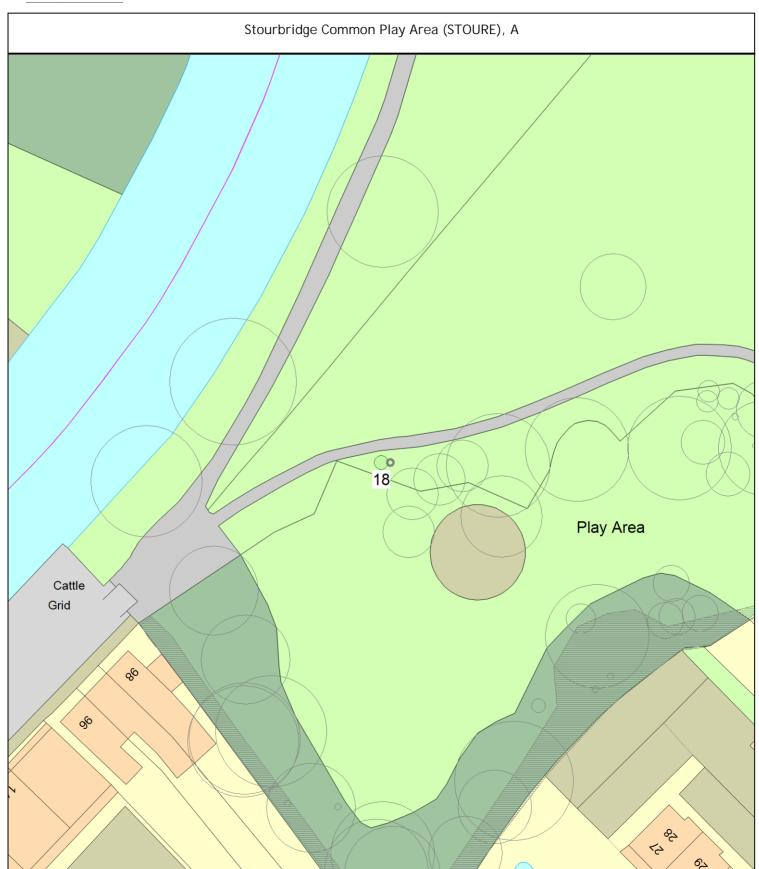
Stanesfield Road (STANER), Abbey 3 15 32 3435

This map is reproduced from Ordnance Survey material with the permission of Her Majesty's Stationery Office (c) Crown copyright.

Unauthorised reproduction infringes Crown copyright and may lead to prosecution or civil proceedings." Cambridge City Council (Licence No. 100019730) 2006.



Sheet: 82 of 88



This map is reproduced from Ordnance Survey material with the permission of Her Majesty's Stationery Office (c) Crown copyright.
Unauthorised reproduction infringes Crown copyright and may lead to prosecution or civil proceedings." Cambridge City Council (Licence No. 100019730) 2006.



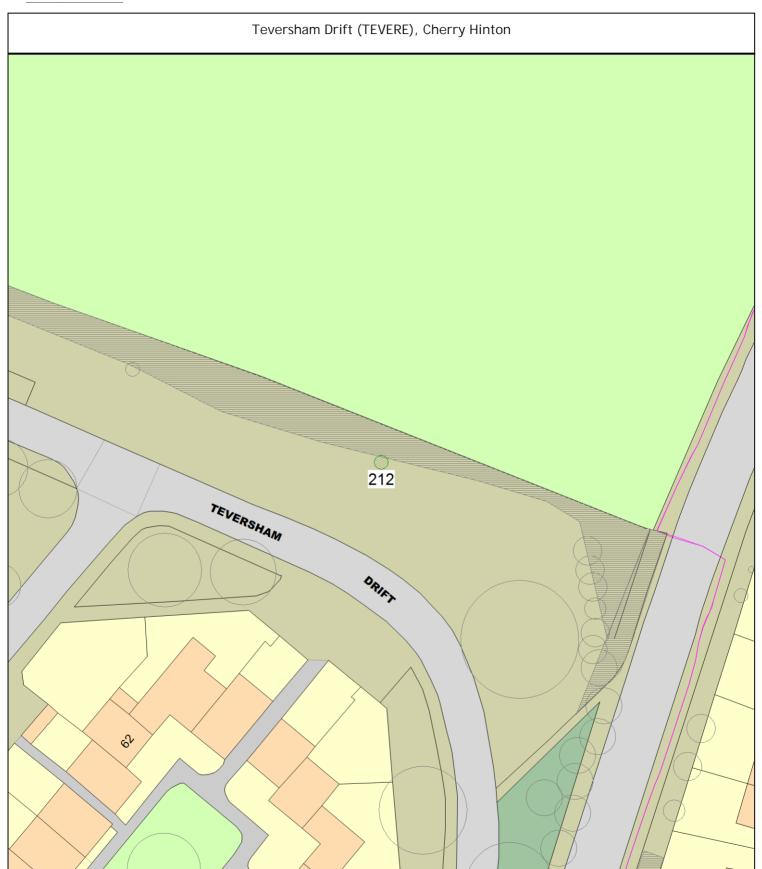
Sheet: 83 of 88

Item Ref: 02145





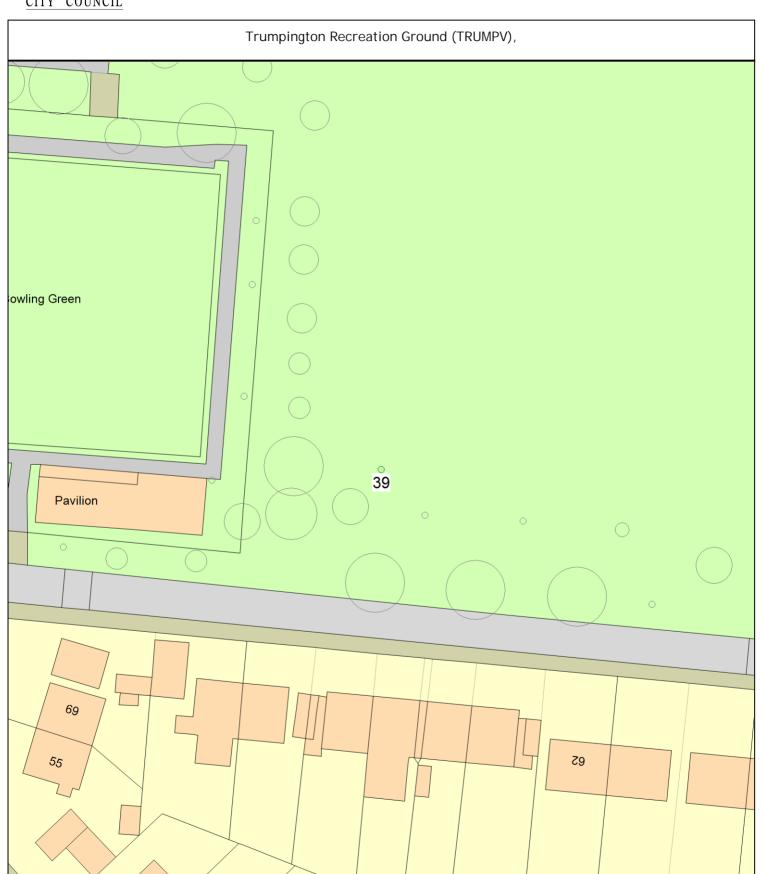
Sheet: 84 of 88



This map is reproduced from Ordnance Survey material with the permission of Her Majesty's Stationery Office (c) Crown copyright.
Unauthorised reproduction infringes Crown copyright and may lead to prosecution or civil proceedings." Cambridge City Council (Licence No. 100019730) 2006.



Sheet: 85 of 88



This map is reproduced from Ordnance Survey material with the permission of Her Majesty's Stationery Office (c) Crown copyright.
Unauthorised reproduction infringes Crown copyright and may lead to prosecution or civil proceedings." Cambridge City Council (Licence No. 100019730) 2006.



Sheet: 86 of 88



This map is reproduced from Ordnance Survey material with the permission of Her Majesty's Stationery Office (c) Crown copyright.
Unauthorised reproduction infringes Crown copyright and may lead to prosecution or civil proceedings." Cambridge City Council (Licence No. 100019730) 2006.



Sheet: 87 of 88

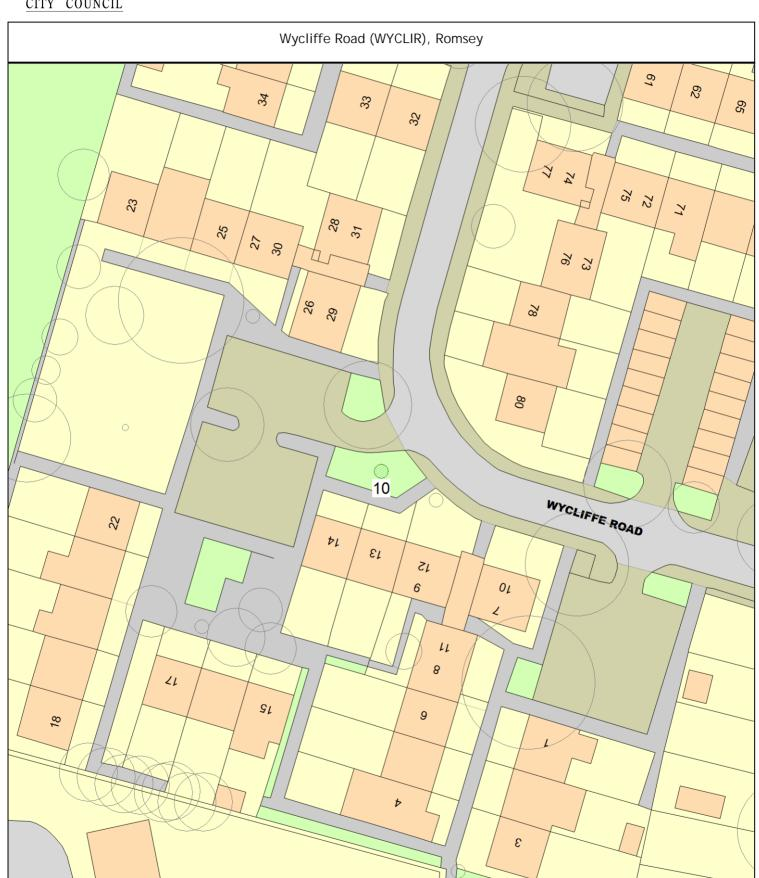


This map is reproduced from Ordnance Survey material with the permission of Her Majesty's Stationery Office (c) Crown copyright.

Unauthorised reproduction infringes Crown copyright and may lead to prosecution or civil proceedings." Cambridge City Council (Licence No. 100019730) 2006.



Sheet: 88 of 88



This map is reproduced from Ordnance Survey material with the permission of Her Majesty's Stationery Office (c) Crown copyright.

Unauthorised reproduction infringes Crown copyright and may lead to prosecution or civil proceedings." Cambridge City Council (Licence No. 100019730) 2006.